# **Bear River Hydroelectric Project**

FERC Project No. 20



## 2012 Annual Report

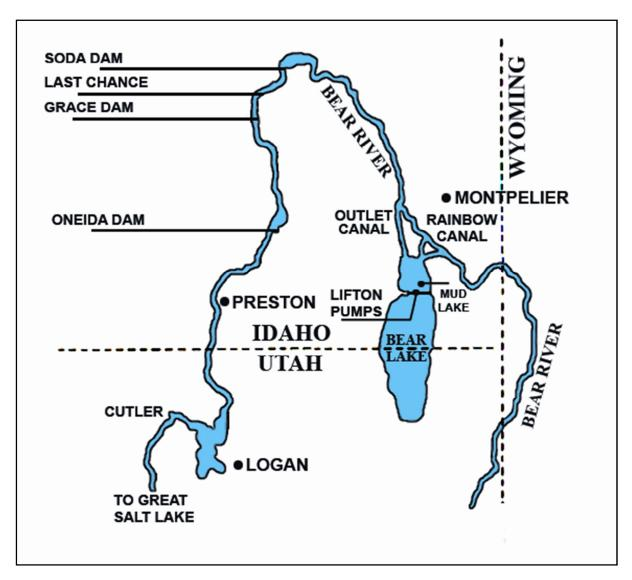
Summary of License Implementation and Compliance





### **Contents**

1.0 Introduction
1.1 Background
1.2 Environmental Coordination Committee
1.3 Report Organization
1.4 Reports and Studies Completed in 2012
2.0 Environmental Coordination Committee Activities4
2.1 ECC Roles and Responsibilities
2.2 ECC Members
2.3 Overview of the Meetings5
3.0 Accomplishments
3.1 Work Completed in 2012
3.1.1 Work Completed by License Article
3.1.2 Work Completed for Cove Decommissioning Site (Order Amending License and Revising Annual Charges [62,205])
3.2 Work Anticipated in 201335
4.0 Funding38
List of Appendices
Appendix A: ECC Members, Alternates and Authorized Signatories
Appendix B: Grace-Cove Site Plan Compliance Monitoring and Performance Tracking
Appendix C: Cove Shoreline Buffer Fence Annual Monitoring Report
Appendix D: Oneida Site Plan Compliance Monitoring and Performance Tracking
Appendix E: Soda Site Plan Compliance Monitoring and Performance Tracking
Appendix F: Grace Dam and Last Chance Site Plan Compliance Monitoring and Performance Tracking
Appendix G: Habitat Enhancement Project Monitoring
Appendix H: 2013 Implementation Schedule



The Bear River Hydroelectric Project is located in southeastern Idaho and includes facilities owned and operated by PacifiCorp Energy at Soda, Grace and Oneida.

## Bear River Hydroelectric Project 2012 Annual Report

Summary of License Implementation and Compliance

#### 1.0 Introduction

Located on the Bear River in southeastern Idaho, the Bear River hydroelectric developments consist of three dams and powerhouses that together have a total installed capacity of 77 megawatts of electrical generation: the Soda, Grace, and Oneida developments. Construction of these developments, known collectively as the Bear River Hydroelectric Project (FERC Project No. 20) was authorized by the U.S. Secretary of Interior in 1907 for irrigation, flood control and hydroelectric generation. Construction of the dams began in 1909 and was completed in 1927, during which time they were originally licensed. A fourth hydroelectric development, Cove, was part of the original hydroelectric project and was decommissioned in 2006.

The company acquired water rights from various holders during the development years of these projects in exchange for perpetual contracts to deliver irrigation water from Bear Lake. Water rights were further defined by court decrees, the Bear River Compact (as revised), and other subsequent agreements. The Bear River Project is largely dependent on irrigation water pumped from Bear Lake into the river system to generate power.

Between 1976 and 1981, the Federal Energy Regulatory Commission (FERC) issued new licenses for the Soda, Grace-Cove, and Oneida projects. These FERC licenses expired in October 2001.

In the late 1990s, as the expiration of the licenses approached, PacifiCorp initiated the relicensing process. After extensive studies and agency consultation, this process culminated in the signing of the Bear River Settlement Agreement (Settlement Agreement) on August 28, 2002.

FERC approved the Settlement Agreement and issued a new 30-year license for the Bear River Project on December 22, 2003. The Settlement Agreement and new license requires the provision of recreation enhancements, minimum instream flows to benefit aquatic resources, funds to conserve and benefit natural resources within a defined action area, and other measures related to land management, protection of cultural resources, and restoration of Bonneville cutthroat trout. The Environmental Coordination Committee (ECC), a stakeholder group comprised of signatories to the Settlement Agreement, was formed to consult and make decisions regarding the use of funding, and implementation of license and Settlement Agreement requirements.

The Settlement Agreement (Section 4.6) and License Article 401 specify that a detailed annual report on the activities of the ECC and implementation of protection, mitigation, and enhancement (PM&E) measures be prepared yearly throughout the term of the license.

This annual report fulfills these requirements for the report period of calendar year 2012.

#### 1.1 Background

On September 27, 1999, PacifiCorp filed applications for new licenses for the continued operation of the Soda, Grace, Cove and Oneida hydroelectric developments, now known collectively as the Bear River Hydroelectric Project in Caribou and Franklin counties, Idaho.

A number of motions to intervene in the relicensing proceedings were filed by state and federal agencies, non-governmental agencies, and individuals. On February 13, 2002, FERC issued a "Ready for Environmental Analysis" notice for the Bear River Hydroelectric Project.

On September 25, 2002, PacifiCorp filed an Offer of Settlement pursuant to FERC Rule 602, 18 Code of Federal Regulations § 385.602 to resolve issues concerning the relicensing of the Bear River Hydroelectric Project.

Parties to the Settlement Agreement include PacifiCorp, U.S. Fish and Wildlife Service (USFWS), Bureau of Land Management (BLM), National Park Service (NPS), USDA-Forest Service (USFS), Shoshone-Bannock Tribes (Tribes), Idaho Department of Environmental Quality (IDEQ), Idaho Department of Fish and Game (IDFG), Idaho Department of Parks and Recreation (IDPR), Idaho Council of Trout Unlimited (TU), Idaho Rivers United (IRU), Greater Yellowstone Coalition (GYC), and American Whitewater (AW).

A draft environmental impact statement (EIS) was prepared and issued for public comment on November 1, 2002. The final EIS was issued April 11, 2003. Both the draft and final EISs recommended adoption of the Settlement Agreement terms.

A FERC order approving the Settlement Agreement and issuing a new 30-year license for the Bear River Project was issued December 22, 2003.

Copies of the Settlement Agreement and the FERC license are available from FERC upon request or on PacifiCorp's website at: <a href="http://www.pacificorp.com/es/hydro/hl/br.html#">http://www.pacificorp.com/es/hydro/hl/br.html#</a>

The license required study of alternatives, including decommissioning, for the Cove hydroelectric development near Grace, Idaho. After alternative analysis, an agreement was reached with stakeholders and regulators to decommission Cove. PacifiCorp signed the Cove Settlement Agreement on July 20, 2005. The FERC issued the Cove Decommissioning Order on May 23, 2006, and the dam and water conveyance structures were removed during the summer of 2006. Reclamation of the Cove project area, including the former dam and flume sites, was completed by late fall of 2006.

#### 1.2 Environmental Coordination Committee

Section 4 of the Settlement Agreement establishes a process to facilitate coordination and decision-making concerning implementation of Settlement Agreement measures, which was adopted in Article 402 of the new license. To accomplish this objective, Section 4.1 of the Settlement Agreement provides for the creation of the ECC consisting of representatives from the signing parties. The purpose of the ECC, discussed in Section 4, is to: 1) facilitate coordination and consultation on plans developed by PacifiCorp for the implementation of PM&E measures; 2) propose and approve appropriate PM&E measures; 3) establish appropriate monitoring criteria to evaluate the effects of PM&E measures; 4) coordinate the implementation of PM&E measures; 5) establish appropriate procedures for conducting activities; and 6) establish subcommittees, as necessary, to accomplish these objectives.

#### 1.3 Report Organization

The 2012 Bear River Hydroelectric Project Annual Report provides the following information:

- Section 2.0 Environmental Coordination Committee Activities
- Section 3.0 Accomplishments
- Section 4.0 Funding
- Appendix A: ECC Members, Alternates and Authorized Signatories
- Appendix B: Grace-Cove Site Plan Compliance Monitoring and Performance Tracking
- Appendix C: Cove Shoreline Buffer Fence Annual Monitoring Report
- Appendix D: Oneida Site Plan Compliance Monitoring and Performance Tracking
- Appendix E: Soda Site Plan Compliance Monitoring and Performance Tracking
- Appendix F: Grace Dam and Last Chance Site Plan Compliance Monitoring and Performance Tracking
- Appendix G: Habitat Enhancement Project Monitoring
- Appendix H: 2013 Implementation Schedule

#### 1.4 Reports and Studies Completed in 2012

The Oneida Development Water Year 2012 Operation Report was completed during the 2012 reporting period and has been submitted along with this annual report to the FERC.



Idaho Department of Fish and Game field crew sampling as part of the Bonneville cutthroat trout conservation hatchery evaluation.

#### 2.0 Environmental Coordination Committee Activities

This section provides an overview of ECC roles and responsibilities according to the Settlement Agreement and as subsequently implemented in compliance with Article 402. It also presents a summary of ECC meetings held during the 2012 report period, including major discussion points and decisions made at each meeting.

#### 2.1 ECC Roles and Responsibilities

The purpose and role of the ECC, as defined in Section 4.1 of the Settlement Agreement, is to facilitate coordination and implementation of PM&E measures. Specifically excluded from ECC responsibility and authority is the release of water from Bear Lake for any reason.

The structure and process of the ECC is intended to provide a forum to address time-sensitive matters; early warning of problems; and coordination of member organization actions, schedules, and decisions to save time and expense. The ECC strives to makes collaborative decisions, based on consensus, while implementing the Settlement Agreement.

The ECC is responsible for the following measures, pursuant to the Settlement Agreement (Section 4.1):

- Identify and prioritize (habitat enhancement and land and water acquisition) implementation projects.
- Facilitate coordination and consultation between PacifiCorp and the other parties on plans developed by PacifiCorp for the implementation of PM&E measures.
- Coordinate and monitor implementation of PM&E measures and review ongoing monitoring requirements by PacifiCorp.
- Propose and approve PM&E measures for Bonneville cutthroat trout and other aquatic resources pursuant to the Settlement Agreement. Review and comment on the draft annual report of ECC activities and implementation of the PM&E measures.
- Establish appropriate procedures for conducting its activities consistent with the Settlement Agreement, including protocols for public involvement and community outreach.
- Establish subcommittees as necessary for the purpose of achieving objectives described above and determining size, membership, and procedures of such committees.

#### 2.2 ECC Members

The parties to the Settlement Agreement have each appointed a member and an alternate to the ECC. Appendix A lists the members, their alternates and authorized signatories.

During the 2012 reporting period, the ECC met seven times. The primary purposes of the meetings were to discuss implementation strategies for PM&E measures, to discuss results of studies funded by the ECC, and to report on and coordinate grant fund projects. In addition, the ECC conducted business by conference call three times during 2012. Formal ground rules established and adopted by the ECC provided the functional framework for this collaborative work. ECC member participation in the meetings during 2012 is shown in Table 2-1.

		ECC Meeting Date						
ECC Member	Affiliation	1/18 2/15		4/18	6/20	7/25	9/19	11/14
Blaine Newman Arn Berglund, Alternate	Bureau of Land Management	Х	х	х	х			Х
Marv Hoyt Andrea Santarsiere, Alternate	Greater Yellowstone Coalition	х	х	х	х	х	х	Х
Kevin Lewis Sara Eddie, Alternate	Idaho Rivers United	Х	х					
David Teuscher Arnie Brimmer, Alternate	Idaho Department of Fish and Game	х		х	х	х	Х	
Rick Just Kirk Rich, Alternate	Idaho Department of Parks and Recreation							
Cary Myler David Kampwerth, Alternate	U.S. Fish and Wildlife Service	Х	х	х	х	х	Х	Х
Charlie Vincent Kevin Colburn, Alternate	American Whitewater	х	х	х	х			
Hunter Osborne Yvette Tuell, Alternate	Shoshone-Bannock Tribes							
Lee Mabey Corey Lyman, Alternate	USDA-Forest Service	х	х		х			
Paul Burnett (outgoing rep) Jim DeRito (incoming rep) Warren Colyer, Alternate	Trout Unlimited	Х	Х	х	х	Х	Х	х
Lynn Van Every Greg Mladenka, Alternate	Idaho Department of Environmental Quality	х	х	х	х	х	х	Х
Susan Rosebrough Dan Miller, Alternate	National Park Service							
Mark Stenberg Eve Davies, Alternate	PacifiCorp	Х	Х	х	х	Х	Х	Х

#### 2.3 Overview of the Meetings

This section summarizes the issues covered and areas of consensus reached during ECC meetings over the 12-month report period.

#### **ECC Meeting #1 - January 18, 2012**

- Heard updates on current grant projects and reviewed the ECC's 2012 calendar.
- Reviewed proposed changes to the conceptual agreement for boater flows and adaptive management in the Black Canyon as well as study plans for additional monitoring in the Black Canyon.
- Heard updates on land acquisition fund projects from Sagebrush Steppe Land Trust (SSLT).
- Reviewed updates to PacifiCorp's Memorandum of Agreement (MOA) with SSLT.
- Discussed conservation easement criteria/standards and the ECC's process for approving them.

#### ECC Meeting #2 - February 15, 2012

- Heard updates on current grant projects, the 2011 Annual Report, the whitewater boater flow submittal to FERC, and IDFG's Bonneville Cutthroat Trout Broodstock Report.
- Deferred approval of the Black Canyon Boater Flow Agreement and associated study plans pending further discussion of comments on the fisheries study plan via conference call.
- Reviewed the 2012 grant fund review calendar, the status of grant funds, and proposals received, assigning ECC sponsors as needed.
- Heard updates on land acquisition fund projects from SSLT.
- Expressed interest by consensus in pursuing a conservation easement on a property on Cottonwood Creek.

#### Funding Proposal Subcommittee Meeting - March 21, 2012

Reviewed and ranked 2012 grant proposals.

#### **ECC Meeting #3 - April 18, 2012**

- Heard updates on current grant projects, the 2011 Annual Report, and IDFG's BCT broodstock release plan for 2012.
- Heard information on US Fish and Wildlife Service's Bear River watershed conservation area proposal and the new State Water Plan.
- Approved recommendations on proposed 2012 habitat enhancement projects from the Funding Subcommittee and heard a proposal for a clean-up effort in the Black Canyon.

- Heard an update on the whitewater boater flow submittal to FERC, reviewed revisions to the
  fisheries study plan included in the boater flow agreement, and approved the 2012 Agreement
  for Black Canyon Boater Flows: Extended Study Period and Adaptive Management.
- Heard updates on land acquisition projects from SSLT.
- Reviewed and approved the purchase and sale agreement and conservation easements on the Christensen property.

#### ECC Meeting #4 - June 20, 2012

- Heard updates on current grant projects and 2012 whitewater boater flows and extended Black Canyon monitoring studies. Discussed outside grant management pertaining to ECC habitat enhancement projects that also receive USFWS Partners Program funding.
- Heard concerns regarding whitewater boater flows from irrigation company representatives.
- Approved two additional 2012 habitat enhancement projects recommended by the Funding subcommittee.
- Discussed Idaho water rights and water banking with guest speaker Roger Chase of the Idaho Water Resources Board.
- Heard updates on land acquisition fund projects from SSLT.
- Approved a subject property on Cottonwood Creek and approved the estimated budget. Agreed to fund appraisal in the amount of \$15,000 and begin email discussion of terms and conditions.
- Designated two properties on Eightmile Creek as subject properties and allocated budget for appraisals for both. Future pursuit will require agreement on riparian protections on both properties. Agreed to develop future conditions via email.
- Reviewed proposed changes to PacifiCorp's Memorandum of Agreement with SSLT.
- Approved an annual funding request from SSLT in the amount of \$25,000.
- Participated in a field trip to Kackley Springs.

#### **ECC Meeting #5 - July 25, 2012**

- Heard updates on current grant projects and the monitoring of fish in the Gentile Canal.
- Heard information on a proposed change to IDFG regulations regarding Bonneville cutthroat trout harvest in Bear River tributaries.

- Heard updates on land acquisition fund projects from SSLT.
- Reviewed PacifiCorp's Memorandum of Agreement with SSLT.

#### ECC Meeting #6 - September 19, 2012

- Heard updates on current grant projects, the monitoring of fish in the Gentile Canal, and IDFG's plans for BCT production and stocking for 2012.
- Reviewed proposed changes to the ECC's ground rules.
- Approved funding for a new habitat enhancement project on Trout Creek.
- Heard an update on PacifiCorp's Operations and Compliance Plan for the Bear River Hydroelectric Project.
- Heard updates on land acquisition fund projects from SSLT.
- Adjusted the stewardship funding amount for the Christensen/Mink Creek Conservation Easement.
- Supported the budget for a proposed conservation easement on Eightmile Creek as detailed in the September 17, 2012 scoping report project estimate and based on what is currently known.
- Agreed to have SSLT move forward and granted approval to commission a consultant to prepare
  a riparian improvement plan for a proposed conservation easement on Eightmile Creek and
  incorporate this cost into the budget, bringing the ECC's total cost to approximately \$705,000.
- Agreed to support PacifiCorp's Memorandum of Agreement with SSLT.

#### ECC Meeting #8 - November 14, 2012

- Heard updates on current grant projects, the 2012 Annual Report, the revised Operations and Compliance Plan, USFWS's Refuge Easement Program, Twin Lakes Canal Company's proposed Bear River Dam, and PacifiCorp's Bear Lake water year 2012 operations.
- Reviewed and ranked a new proposed habitat enhancement project.
- Endorsed changes to the ECC's ground rules to clarify "duly noticed" meetings.
- Heard updates on land acquisition fund projects from SSLT, including a report from Biota, the consultant preparing a riparian improvement plan for a proposed conservation easement on Eightmile Creek.

- Approved \$8,000 in additional funding for a high-level assessment of the Bear River on the same property as a proposed conservation easement on Eightmile Creek.
- Approved continued support of a proposed conservation easement on Cottonwood Creek.
- Approved payment of monitoring and management fees to SSLT in the amount of \$125,000.

#### **Conference Calls**

In addition to the regular meetings described above, the ECC conducted business by conference call three times during 2012. The ECC discussed comments on IDFG's fisheries study plan included in the 2012 Agreement for Black Canyon Boater Flows: Extended Study Period and Adaptive Management on February 29. A conference call with SSLT was held October 2 to review consultants' bids to prepare a riparian improvement plan for a proposed conservation easement on Eightmile Creek. ECC members provided input on methods used to develop the riparian improvement plan during a December 2 conference call with SSLT and Biota, the consultant selected to prepare the plan. The Funding subcommittee conducted business by conference call twice during 2012, on May 9 and August 22. Both calls were to discuss proposed habitat enhancement projects.

#### **Consensus Decisions Made by E-mail Vote**

In 2006, the ECC agreed to consensus decision-making by email vote. The following consensus decisions were made by ECC members via email vote during 2012:

- Approved the April 2012 draft meeting notes (vote taken May 3, 2012).
- Approved the June 2012 draft meeting notes (vote taken July 9, 2012).
- Reaffirmed funding for riparian fencing on the Christensen easement (vote taken August 1, 2012).
- Approved selection of consultant Biota to prepare a riparian improvement plan on a proposed conservation easement on Eightmile Creek and support the use of Multiple Indicator Monitoring (MIM) (votes taken October 15 and 17, 2012).
- Approve a habitat enhancement project to seed approximately 15 acres of SSLT's Kackley Preserve with native grasses (vote taken November 15, 2012).
- Approve the November 2012 draft meeting notes (vote taken December 18, 2012).

#### 3.0 Accomplishments

This section presents the actions taken during 2012 toward requirements in the Settlement Agreement and PacifiCorp's 30-year license for the Bear River Hydroelectric Project, as defined in FERC's Order Approving Settlement Agreement and Issuing New License from December 22, 2003. The agreed-upon schedule for implementing PM&E measures is described in Exhibit 1 of the Settlement Agreement. A modified schedule was proposed and approved in the Implementation Plan prepared for the Bear River Project.

The PM&E measures schedule in the Settlement Agreement was modified due to requirements in the new license. With each annual report, an implementation schedule for the upcoming year will be presented that updates and replaces the implementation schedule filed with the Implementation Plan on May 28, 2004, and the schedule included in the previous annual report. The 2013 Implementation Schedule is included in Appendix H of this report.

A discussion of the activities associated with each of the PM&E measures is presented in Table 3.1-1 by License Article for the report period January - December 2012. A description of funding amounts deposited and disbursed during 2012 is provided in Section 4.0 - Funding.



The Oneida Narrows riparian protection project, funded by the ECC in 2010, excludes cattle from the Oneida Narrows Boater take-out on BLM land along the Bear River.

License Article	Accomplishments 2012	Comments	Future Plans 2013
401	2011 Annual Report was filed with FERC.	Annual Report preparation and filing. To include studies and reports completed along with accounting for funds.	2012 Annual Report filed before March 1, 2013.
402	Environmental Coordination Committee meetings were conducted on January 18, February 15, April 18, June 20, July 25, September 19, and November 14.	ECC meetings were facilitated by PacifiCorp.	Meetings are expected to continue on approximately a bi-monthly schedule through 2013. The main agenda items for regular meetings will be grant administration for the habitat enhancement and land and water acquisition fund, along with the Bonneville cutthroat trout conservation hatchery program.
403	No new actions.	IDFG released the first Bonneville cutthroat trout produced at the hatchery at Kackley Springs on April 20, 2011. IDFG provided a final report of broodstock development activities dated January 24, 2012.	This license article is complete.
404	IDFG released 8,000 Bonneville cutthroat trout that were raised in 2011. Approximately 20,000 were produced during 2012 and will be released in 2013.	A Conservation Hatchery Agreement was executed with IDFG March 13, 2011. The Conservation Hatchery Program commenced December 22, 2011.	IDFG will continue to produce Bonneville cutthroat trout at the Grace Hatchery. Approximately 20,000 Bonneville cutthroat trout will be released in the Thatcher Reach in 2013. Conservation hatchery support payment will be made in 2013.
405	Funding requests were rated and ranked by subcommittee at a March 21 meeting and approved by the ECC at the April 18, June 20, and September 19 meetings and by email vote in November 2012.	Thirteen habitat enhancement projects were approved for funding during 2012: Cottonwood Creek Fish Screens Fish Screen Tender Gentile Canal Entrainment Study Hansen Fencing Harris Spring Restoration and Repair Ovid Creek Corral Relocation Sediment Removal on Spring and Stauffer Creek Smith Bear River Fencing and Alternate Water Source	Subcommittee is scheduled to evaluate new projects March 13, 2013, and will present recommendations to the ECC at its April 24, 2013 meeting.

License Article	Accomplishments 2012	Comments	Future Plans 2013
		Stauffer and Spring Creek Fencing	
		Kackley Springs Dike Repair	
		Black Canyon Dump Cleanup	
		Trout Creek Restoration	
		Kackley (Trust Property) Seeding	
		Set Aside of Maintenance/Overruns	
		Monitoring was completed for previous habitat projects.	
406	A 1033-acre conservation easement was closed on Mink Creek in Franklin County.	Land and Water Acquisition Fund	Because of the opportunistic nature of Land and Water Acquisition Fund proposals, they will be evaluated for funding at any time of the year.
	Evaluation of two new conservation easement projects was started in 2012		The two new conservation easement projects that were started in 2012 may close in 2013.
407	No new actions.	The final report was transmitted to FERC with the January 31, 2012, report on Boater Flows.	Activities under this license article are complete.
408	Notification of annual maintenance activities and timeframes were given to the ECC by the Environmental Coordinator on March 23, August 28, September 5, October 8 and October 16.	The licensee shall maintain continuous minimum bypass flows from the project development as follows:	The minimum stream flow requirements will continue in accordance with procedures described in the Operations and Compliance Plan.
	September 3, October 8 and October 10.	(a) Below the Soda Dam: year-round minimum flow of 150 cfs, or inflow into the Soda reservoir, whichever is less;	Annual maintenance schedule to be given to ECC before April of 2013.
		(b) Grace bypassed reach: a year-round minimum bypass flow of 63 cfs or inflow, whichever is less, in addition to 2 cfs leakage below the Grace Dam;	
		(c) Oneida reach below the powerhouse: a year- round minimum flow of 250 cfs or inflow,	

License Article	Accomplishments 2012	Comments	Future Plans 2013
		whichever is less, in addition to 1 cfs leakage below Oneida Dam.	
409	Continued suspension of Art.409 Fish Stranding Minimization Plan was approved by FERC on October 17, 2012, in an issuance that confirmed that PacifiCorp had complied with Ordering paragraph (b) of FERC's June 3, 2011, Order Approving Suspension of the Fish Stranding Minimization Plan.	On May 18, 2012, the Final Agreement on Boater Flows was filed with FERC. This agreement included the ECC's recommendation to not reinstate Art. 409.	No future action is required.
410	No new actions.	Kackley Springs Reroute Project	This license article is complete. Future land management activities around the springs will be conducted in accordance with the Grace/Cove Site Plan.
411	No new actions.	Dam Leakage Minimization Plan	On-going measurement in compliance with license.
412	Implement ramping rate limitations.  Notification of annual maintenance activities and timeframes were given to the ECC by the Environmental Coordinator via email. See Article 408 summary.	Ramping rate limitations are being followed at Grace, Soda, and Oneida.  The ECC determined that a 1 FT/HR down ramp rate would be used for boater flows (see also summary for Art. 409, above).	The ramping rate limitations will continue in accordance with procedures described in the Operations and Compliance Plan.
413	On-going.	Compliance with Clean Water Act Section 401 Certification.	Idaho Department of Environmental Quality will continue to collect water quality monitoring data during boater flow events in 2012, 2013 and 2014 to inform potential future management decisions.
415	Operations and compliance issues were handled according to the provisions of the Operations and Compliance Plan issued April 7, 2005.	Includes description of equipment and methods for compliance with instream flow and ramping requirements.	Submit updated Operations and Compliance Plan to FERC in 2013. Updates include new stream flow gaging equipment, change in compliance point at Grace Dam, operations directions for transition from minimum stream flow at Grace Dam to inflow and publication of USGS stream flow data and gage maintenance.

License Article	Accomplishments 2012	Comments	Future Plans 2013
416/417	Park maintenance payment was made to Caribou County for 2012 funding.  Law enforcement payment was made to Franklin County for 2012 funding.  Dust abatement applications were made around the campgrounds and day-use area in the Oneida Canyon.  Oneida Campground maintenance payment was made to USDI-BLM for 2012 funding.	Recreation Site Maintenance	Implement annual dust abatement measures     Maintain signs and recreation sites     Make annual payment to Caribou County     Make annual payment to USDI-BLM     Make annual payment to Franklin County Sheriff     Perform Recreation and Traffic Safety Plan and Site Plan recreation elements annual monitoring as specified
418	No new action.	Boating Flow Release Plan	Actions required under this license article are complete.
419	A total of nine boater flow releases were made on four weekends in 2012. Three two-day events and one three-day event were provided on the following days: April 28 and 29; May 5 and 6; May 19 and 20; and June 1, 2, and 3.	Boating Flow Release Schedule	Per the new 2012 ECC boater flow agreement, four weekends of scheduled boater flows will be released between April 1 and June 5. A down ramp rate of 1 FT /HR will be used.
420	Recreation flows were provided in relation to required irrigation releases. During the period June 18 - September 8, high irrigation demand resulted in flows above 900 cfs in the Oneida Narrows reach.  Operational regime report was filed with IDEQ.	Oneida Development Water Year 2012 Operations Report is submitted to FERC with this annual report.	When water is available, flows below the Oneida powerhouse will be greater than 900 cfs, as described in the Operations and Compliance Plan.

License Article	Accomplishments 2012	Comments	Future Plans 2013
421	In 2012, a boater flow schedule was developed with American Whitewater after PacifiCorp provided the 2012 water year forecast. The schedule was provided to the ECC for review and submitted to FERC. The flow schedule was posted on the PacifiCorp website and information provided on the Flow Phone.	Boating Flow Forecasting Plan	Implement the "Agreement for Black Canyon Boater Flows: Extended Study Period and Adaptive Management." This will provide four weekends of scheduled flows between April 1 and June 5, at 1 FT/HR downramp rate and continue suspension of Art. 409. PacifiCorp will provide the flow forecast, develop a schedule with American Whitewater, and post the schedule on the Bear River website and Flow Phone. 2013 schedule to be submitted to FERC prior to March 20, 2013.
422	Maintained website and Flow Phone.	PacifiCorp Flow Phone: (800) 547-1501  Bear River Implementation website:  http://www.pacificorp.com/es/hydro/hl/br.html #	In addition to river flow information, the website also provides ECC agendas, meeting notes, reports and other documents related to implementation of the license.
423	A cultural resource training presentation was prepared and presented to Bear River operations staff.  Annual Report of HPMP activities was provided to FERC.  Interpretive signs were manufactured and installed for all signs except those covering Native American use of the area. Eight signs total were installed that covered historical information on the Grace, Cove and Oneida developments in addition to Doc Kackley, the Oneida Plant Disaster and Bonneville Cutthroat Trout.  A consultation meeting and field trip were held with the Shoshone Bannock Tribe concerning traditional cultural properties and interpretive signs.	Historic Properties Management Plan	<ul> <li>Continue to follow HPMP guidance for project review.</li> <li>Provide HPMP report to FERC before January 22, 2013, deadline.</li> <li>Continue to work with Tribes on Native American interpretive signs and traditional cultural propery consultation</li> <li>Provide staff cultural resource training.</li> </ul>

License Article	Accomplishments 2012	Comments	Future Plans 2013
424/425/426	<ul> <li>The updated Article 424 Land Management and Buffer Zone Plan was submitted to FERC with the 2011 Annual Report.</li> <li>Remaining interior cross fencing was removed at Alexander Reservoir, Grace, and Cove.</li> <li>Fence repair and maintenance was conducted at Alexander, Grace, Cove, and Oneida.</li> <li>Noxious weed control activities were completed in all site plan areas.</li> <li>Performance tracking and compliance monitoring was completed for all site planning areas. Forms are attached to this annual report.</li> </ul>	The original Land Management Plan was approved by the FERC on April 11, 2006. A revised plan was submitted to FERC with the 2011 Annual Report. The LMP describes development of site plans for five project areas and stipulates the contents of the site plans. Site plans will be implemented no later than 10 years after LMP approval.  Site plans and implementation were prioritized into the following order:  1) Grace-Cove, (Complete, with exception of evaluating the need for exclusion fencing along the flowline in 2013. Repair these fences if needed.  2) Oneida, (Complete, with exception of one fence line that will be removed and relocated to property line in 2013.)  3) Soda, (Complete)  4) Grace Dam (Complete)	<ul> <li>Continue monitoring as required for Grace-Cove, Oneida, Soda, and Grace and Last Chance site plans.</li> <li>Ongoing maintenance of fences, gates and boundaries in all site plan areas.</li> <li>Monitor compliance with site plan implementation measures and performance of those measures. Take corrective actions as identified.</li> <li>Noxious weed control.</li> <li>Maintain Cove Buffer shoreline fence on noncompany lands, per Art 426 requirements.</li> <li>Perform minor updates to the Oneida and Grace-Cove site plans for consistency with 2011 LMP updates.</li> <li>Continue to closely monitor and address as needed off-road trespass issues at Soda.</li> <li>Address various minor issues noted in 2012 Compliance and Performance Tracking monitoring at each of the four planning areas.</li> <li>Evaluate Grace flowline fences and the need to repair them as part of site plan implementation.</li> <li>Report on implementation in the Annual Report.</li> </ul>
427	No new actions.	Expanded FERC Project Boundary	Required actions are complete.

License Article	Accomplishments 2012	Comments	Future Plans 2013
Order Amending License and Revising Annual Charges – 62,205	No new actions.	Cove Decommissioning Order	Address with the ECC the final disposition of the Cove water right as stipulated in the July 20, 2005, settlement agreement for decommissioning.

#### 3.1 Work Completed in 2012

#### 3.1.1 Work Completed by License Article

#### Implementation Plan and Annual Reporting (License Article 401)

This 2012 Annual Report was prepared in consultation with the ECC to: 1) describe activities that PacifiCorp undertook or prepared pursuant to the requirements of the license during the year 2012; 2) describe anticipated activities that will be undertaken in the coming year pursuant to the requirements of the license; and 3) provide a report of all funding accounts, including funds spent, balance of accounts, and available remaining funds.

PacifiCorp's accomplishments in regard to licensing requirements are summarized in Table 3.1-1, and are discussed in more detail in the following sections of the report. Anticipated activities for 2013 are listed in section 3.2 and Appendix H. An accounting of funds is included in Section 4.0.

#### **Environmental Coordination Committee (Article 402)**

The Environmental Coordination Committee (Table A-1) met seven times during the 2012 reporting period. The meetings were facilitated by PacifiCorp's environmental coordinator, Mark Stenberg. In addition, the ECC conducted business by conference call three times during 2012 and made six consensus decisions via email. A summary of the ECC's activities is provided in Section 2.0. ECC meetings are expected to continue approximately every other month in 2013, or more frequently as determined by the ECC and PacifiCorp's environmental coordinator.

#### Bonneville Cutthroat Trout Restoration Study Plan (Article 403)

The Bonneville Cutthroat Trout (BCT) Restoration Study Plan, prepared in consultation with the ECC, was completed in late 2004. It included study plans for genetic sample analysis, irrigation diversion/barrier mapping and aerial photography, telemetry studies, and broodstock development.

Thermal imaging of the Bear River was completed during 2007 and the images were archived at Utah State University's Water Lab, PacifiCorp's headquarters, and with IDFG and IDEQ. Work on the irrigation diversion/barrier mapping was discontinued by the ECC in 2006 when it was learned that similar information was available from another source. The funding for this study was subsequently transferred by ECC decision and applied to the thermal imaging effort. In 2007 a more intensive and limited area irrigation diversion mapping study was proposed by IDFG. The ECC approved funding for this effort from the Land and Water Acquisition fund under the rationale that the results will assist with project prioritization and funding decisions.

The genetics study was completed by IDFG during 2007. IDFG completed its final report on the Telemetry Study during 2009. Results of these studies were synthesized in a Comprehensive Bonneville Cutthroat Trout Restoration Plan prepared by PacifiCorp in consultation with the ECC during 2008.



Idaho Department of Fish and Game field crew sampling the Black Canyon of the Bear River as part of the Bonneville cutthroat trout conservation hatchery evaluation.

A funding agreement for the disbursement of broodstock funds was drafted by PacifiCorp and IDFG during late 2008. IDFG chose to proceed initially with a broodstock program focusing on fish from the Thatcher reach, between Grace Dam and Oneida Reservoir, and utilized the state's Grace Fish Hatchery near Grace, Idaho to rear broodstock. Disbursement of broodstock development funding for 2008 and 2009 was made upon completion of the funding agreement in early 2009. A final payment was made in 2010. Funding was used by IDFG to improve the spring source and water supply to the hatchery to better protect the broodstock from the potential for disease and cross contamination within the hatchery. A portion of the funds were used to support collected fish at Kent Clegg's spring-fed fish ponds in Grace, Idaho. In addition, IDFG produced 19,000 Bonneville cutthroat trout fingerlings at the Grace Hatchery during 2010. On April 20, 2011, IDFG released the first Bonneville cutthroat trout produced at the hatchery at the site of the Kackley Springs reroute project. Approximately 9,000 fish

were produced in 2011 and released in 2012. Also of note in 2012, IDFG ceased stocking rainbow trout in the Thatcher Reach. Approximately 20,000 Bonneville cutthroat trout were produced in 2012 for release in the Thatcher reach during 2013.

#### Conservation Hatchery Plan (Article 404)

The Conservation Hatchery Plan was completed in 2004 as part of the Implementation Plan. This plan describes the use of funding for the purpose of stocking native Bonneville cutthroat trout in the action area. Guidance for stocking Bonneville cutthroat trout was developed over the first seven years of the license as Bonneville cutthroat trout restoration studies were conducted and the Bonneville Cutthroat Trout Restoration Plan was developed. A draft Conservation Hatchery Agreement was prepared by IDFG during 2011 and the Conservation Hatchery Program commenced December 22, 2011. IDFG provided a final report of broodstock development activities on January 24, 2012 and the first conservation hatchery payment was made. Hatchery payments of \$100,000 will be made available each year through the end of the license term for implementation of this article, or acceptable alternative use.

#### Habitat Restoration Plan (Article 405)

The Habitat Restoration Plan was completed in 2004 as part of the Implementation Plan, and a FERC order approving the plan was issued on March 22, 2005. This plan describes the use of funding for actions that benefit and restore aquatic and riparian habitat for Bonneville cutthroat trout, as well as other fish and wildlife. Action items implemented by the Habitat Restoration Program are decided upon and prioritized by the ECC. These actions are scheduled and implemented by the ECC on an annual basis. Annual funding of \$167,000 (escalated annually) began on December 22, 2004 and will continue through the end of the license term.

In 2005, the ECC formed a subcommittee to develop proposal and application forms for individuals and organizations seeking funding from the ECC for habitat enhancement projects. The subcommittee also developed evaluation criteria for proposals. A schedule for solicitation of funding proposals was set, and the subcommittee meets yearly in the spring to review and rank projects. The ECC at large then votes on the subcommittee's recommendations for funding. PacifiCorp initiated monitoring for the habitat enhancement projects; the results for the 2012 monitoring effort are presented in Exhibit G.

Prior to the 2012 review period, flyers were distributed to ECC members, local USDA-Natural Resource Conservation Service (NRCS) offices, and previous applicants to announce habitat enhancement funding availability and to request proposals. Application materials were posted to PacifiCorp's website.

The ECC received 10 proposals for habitat enhancement funding during the 2012 spring review period. These proposals were reviewed and ranked by subcommittee members on March 21, 2012. The subcommittee's rankings and funding recommendations were presented to the ECC for approval on April 18, 2012. Nine habitat enhancement projects totaling \$159,759 were approved for funding by the ECC at that meeting. An additional \$20,000 was set aside for potential maintenance/overruns. Four

projects were approved by the ECC later in the year, two at the June meeting, one at the September meeting, and one by email vote in November. Habitat enhancement projects approved by the ECC during 2012 are described below.

#### **Cottonwood Fish Screens**

The ECC awarded \$39,000 to Trout Unlimited for an estimated \$168,000 project to fabricate and install rotary drum fish screens for the Davis and Treasureton diversions on upper Cottonwood Creek. The project will eliminate the entrainment of fish in canals at two problematic irrigation diversions on Cottonwood Creek. Upper Cottonwood Creek contains a strong population of resident Bonneville cutthroat trout and has the potential to produce large numbers of juvenile BCT on an annual basis. Shepherding this excess production to the mainstem Bear River is expected to increase numbers of migratory native trout in the Thatcher reach of the Bear River. This project will compliment fish passage and screening efforts taking place downstream, as well as BCT recovery efforts underway throughout the Thatcher reach.



A fish screen on the lower diversion of Cottonwood Creek, funded by the ECC in 2005, prevents fish from being entrained in the irrigation canal.

#### Fish Screen Tender

Idaho Department of Fish and Game was awarded \$12,000 for an IDFG employee to maintain and adjust fish screens in the action area during the summer of 2012. The goal of this project is to ensure that fish

screens in the action area, including those funded by the ECC, continue to function well during the irrigation season.

#### **Gentile Valley Canal Entrainment Study**

The ECC awarded \$8,200 to IDFG for an estimated \$16,500 project to use PIT tagging to determine BCT entrainment loss into the Gentile Valley canal and if screening is necessary to reestablish BCT in the Black Canyon. Three-hundred fingerling BCT from the conservation hatchery program were tagged for this study during 2012, the first year of a three-year study. IDFG deems this information critical in determining the success of the conservation hatchery BCT stocking efforts in this area.

#### **Hansen Fencing**

The ECC awarded \$29,000 to private landowner Vincent Hansen to exclude cattle from the mainstem Bear River by installing 1.83 miles of four-strand barbed wire fencing on his property just upstream of Thatcher and the Franklin/Caribou county line. Cattle currently have access to the Bear River from this property and the project is expected to allow riparian vegetation to increase in vigor and diversity and to improve water quality by reducing erosion.

#### Harris Spring Restoration and Repair

Private landowner Laurie Harris was awarded \$7,500 to repair and enhance a previous ECC-funded project completed in 2007. The 2007 project excluded livestock from numerous springs that originate on the Harris property and provided off-site watering troughs, one of which required the use of a pump. The pump failed, and this project includes replacement of the pump as well as measures to prevent the pump from failing again. Habitat improvements to this spring complex will advance the establishment of a fish community in the spring system and provide the opportunity to reestablish BCT in this tributary to the Bear River through the conservation hatchery program.

#### **Ovid Creek Corral Relocation**

The ECC awarded \$34,000 to private landowner Mark Parker for a \$288,000 project to relocate corrals, install containment ponds and berms, fence off Ovid Creek to exclude cattle, and install a stock watering system on a 218-acre grass hayland and winter calving and feeding operation near Ovid, in Bear Lake County, Idaho. The project, which is also receiving funding from the NRCS, is expected to reduce sedimentation and nutrient loads in Ovid Creek and will complement other ECC-funded projects in this watershed.

#### Sediment Removal on Spring, Stauffer, and Whiskey Creeks

U.S. Geological Survey (USGS) researcher Adam Sepulveda was awarded \$5,059 in 2012 for a project to remove fine sediments from BCT spawning and rearing habitat in Spring, Stauffer, and Whiskey creeks using a sand wand system. This project was approved by the ECC in 2011 but high flows prevented execution of the project that year. The \$5,059 award will cover cost increases beyond the original award and allow the project to move forward. BCT persistence in the Bear River basin is threatened by the high sediment loads that have resulted from poor land use practices. Excessive sediment degrades BCT

spawning and rearing habitat and decreases food quality. This project will benefit resident BCT in the Stauffer Creek drainage and in Whiskey Creek.

#### Smith Bear River Fencing and Alternate Water Source

The ECC awarded private landowner Dalene Smith \$5,000 for a \$38,000 project to eliminate livestock access to the Bear River on her property, one mile upstream of the Highway 34 bridge in Riverdale, Idaho. The project includes fencing off 2,500 feet of the Bear River, installing an off-stream livestock watering system, and creating a 35-foot buffer to provide wildlife habitat and provide a sediment and nutrient trap. The project, which is also receiving funding from the NRCS and U.S. Fish and Wildlife Service, will reduce streambank erosion and reestablish riparian cover along the bank of the Bear River.

#### **Stauffer and Spring Creek Fencing**

USGS researcher Adam Sepulveda was awarded \$20,000 for a \$55,842 project to reduce livestock grazing impacts to BCT in the Stauffer Creek drainage by installing buck and rail fencing, cattle crossings, and bottomless culverts on Spring Creek and replacing several fence sections on Stauffer Creek destroyed during high flows in 2011. The project will reduce sediment loads in the streams, prevent further degradation to cutthroat trout habitat, improve the overall health of native fish and stream invertebrates, and increase the quality and quantity of habitats that can support spawning cutthroat trout.

#### **Kackley Springs Dike Repair**

PacifiCorp was awarded \$12,000 to repair the western-most dike on the main pond at Kackley Springs so that water levels in the pond could be increased. The project will improve important rearing habitat for BCT. In particular, it will increase the water depth in the main pond by approximately 18 inches and increase its suitability for rearing of fish. This project continues the work completed in 2009 that removed old water control structures, refilled the ponds and created a 1/3-mile reconnection channel between the pond and the Bear River. In 2010, an upstream migration barrier and fish sorting trap was installed and in 2011 BCT from the Conservation Hatchery Program were released into the reclaimed wetland complex. PacifiCorp has also applied for and received approval of a water right to protect the flows in the complex for instream aquatic benefit.

#### **Black Canyon Dump Cleanup**

The ECC awarded Glen Gibson \$10,000 for a project that would remove many tons of debris from the east bank along a mile-long stretch of the mainstem Bear River in the Black Canyon. The work is subsidized significantly by the sale of scrap steel but that revenue does not fully cover operating costs, estimated at \$1,000 per day. Cleanup of the tons of debris that have accumulated in the canyon over the years will allow habitat restoration and result in water quality improvement in an area targeted for BCT recovery.

#### **Trout Creek Restoration**

The ECC agreed to fund up to \$15,554 and donate rock for a project that would reshape a channelized reach of Trout Creek on private land owned by project proponent Nathan Hale. The project will restore the stream channel, stream bank, increase cover, and provide spawning habitat for BCT on a relatively short stretch (<0.5 mile) of stream. This project, which is also receiving funding from the NRCS, will complement a recent series of upstream habitat improvements on Trout Creek.

#### **Kackley Springs Reseeding**

SSLT was awarded \$2,500 for native reseeding of an approximately 15-acre area west of Kackley Springs. The goal of the project is to plant native seeds on the Kackley property in an effort to reduce undesirable and weedy vegetation.

#### Land and Water Acquisition Plan (Article 406)

The Land and Water Acquisition Plan was completed in 2004 as part of the Implementation Plan and an order approving the plan was issued by FERC on March 22, 2005. This plan describes the funding provided to acquire available land and water rights in the action area. Actions pursuant to the Land and Water Acquisition Program are decided upon and prioritized by the ECC. Annual funding of \$300,000 (escalated annually) for this purpose began December 22, 2004 and will continue through the end of the license term.

In 2005, the ECC formed a subcommittee to develop proposal and application forms for individuals and organizations seeking funding from the ECC for land and water acquisition projects. The subcommittee also developed evaluation criteria for proposals. Due to the opportunistic nature of land and water acquisition fund projects, the ECC voted in 2007 to accept and evaluate such proposals year-round. They are approved by consensus agreement among ECC members at large.

In 2006 PacifiCorp entered into a Memorandum of Agreement with SSLT to acquire properties using the license-required Land and Water Conservation Fund. The 2006 memorandum described the process for the trust to acquire properties once approved by the ECC. The MOA was updated by PacifiCorp and Sagebrush Steppe during 2012 and the updated MOA received a vote of support from the ECC at its September meeting.

To date, funds expended from the Land and Water Conservation Fund have protected more than 2,000 acres, including a 1033-acre conservation easement which closed in July 2012 that will protect portions of Mink Creek and adjacent upland habitat. Table 3.1-2 summarizes the acres, type of acquisition, whether conservation easement or fee title, and length of river bank protected to date.

Prior to the 2012 review period, flyers were distributed to ECC members, local USDA-Natural Resource Conservation Service offices, and previous applicants to announce land and water conservation funding availability and request proposals. Application materials were posted to PacifiCorp's website. Evaluation of two new conservation easement projects was started in 2012.

Downel	A 040 0 00	Make ale a de c	Dete	Linear Feet of Riparian Protection*		
Parcel	Acreage	Waterbody	Date	Left Bank	Right Bank	
Conservation Easemer	nts		l	l		
Cove Easement 1 Olsen	0.25	Bear River	2006	342		
Cove Easement 2 Hansen	0.04	Bear River	2006	29		
Cove Easement 3 McCurdy	0.68	Bear River	2006	758		
Cove Easement 4 Olsen	0.24	Bear River	2006	343		
Cove Easement 5 Harris	1.0	Bear River	2006	740		
Henderson Preserve	210	Bear River	2008	4,406	4,114	
Harris Preserve	116	Bear River	2009	2,899		
Upper Christensen	767	Mink Creek	2012	3,250	3,250	
Lower Christensen	261	Mink Creek	2012		2,500	
Riparian Christensen	5	Mink Creek	2012	1,250	1,250	
Fee Title						
Kackley Preserve	157	Bear River	2006	1,964	3,402	
		Kackley Creek	2006	2,661	2,790	
Cove Preserve	2.3	Bear River	2006		772	
Deep Creek Preserve	435	Bear River	2010	1,767	1,812	
Conservation land pur Water Conservation Fu					ect Land and	
Fee Title						
McCammon Parcel	77.5	Bear River	2006		4,696	

In June 2012, the ECC approved an expenditure of \$25,000 from the Land and Water Conservation Fund for SSLT staff support from June 2012 – June 2013. In November 2012, the ECC approved a payment of \$12,500 to SSLT from the Land and Water Conservation Fund for 2012 management and monitoring fees.



The Lower Christensen conservation easement, which closed in 2012, is located along Mink Creek in Franklin County, Idaho. The conservation easement will permanently protect the property's diverse open space values, including riparian woodlands along Mink Creek, as well as prime agricultural and ranch land.

#### Black Canyon Monitoring Plan (Article 407)

The Black Canyon Monitoring Plan was completed and filed on December 23, 2004 with FERC, which in turn issued an order modifying and approving the plan on February 17, 2005. Based on comments received during a subsequent outside peer review of the plan, a revised Black Canyon Monitoring Plan was prepared and circulated to ECC members for approval, then filed with FERC on June 10, 2005. An order approving the plan was issued October 13, 2005.

In 2005, Oasis Environmental was selected to conduct the monitoring study in Black Canyon and the first round of monitoring took place in October of that year. The third year of monitoring was completed in October 2007 and marked the end of baseline studies in the Black Canyon. The sixth and final year of Black Canyon Monitoring was completed during 2010, and a final report on the six-year study of Black Canyon entitled, "Effects of the Variable Flow Regime on the Ecology of the Black Canyon of the Bear River, Idaho" was received by the ECC for review and comment April 12, 2011. ECC comments on the plan were addressed and the report was made final September 12, 2011. Activities under this license article are now complete.

#### Minimum Flow Requirements (Article 408)

In compliance with section 3.2.1.1 of the Bear River Settlement Agreement, PacifiCorp's environmental coordinator provided notification of annual maintenance activities and time frames to the ECC via email

on March 23, August 28, September 5, and October 8 and 16, 2012. PacifiCorp's annual maintenance schedule for 2012 was provided to the ECC before April 2012.

Minimum flow requirements were revised May 23, 2006, when FERC issued its Cove Decommissioning Order, amending Article 408:

The licensee shall maintain continuous minimum bypass flows from the project development as follows:

- 1. Below the Soda Dam: year-round minimum flow of 150 cfs, or inflow into the Soda reservoir, whichever is less;
- 2. Grace bypassed reach: a year-round minimum bypass flow of 63 cfs or inflow, whichever is less, in addition to 2 cfs leakage below the Grace Dam;
- 3. Oneida reach below the powerhouse: a year-round minimum flow of 250 cfs or inflow, whichever is less, in addition to 1 cfs leakage below Oneida Dam.

These minimum stream flow requirements will continue in accordance with procedures described in the Operations and Compliance Plan.

In 2011, PacifiCorp installed a low level release valve at Grace Dam to improve the measurement and delivery of the required minimum instream flow in the Black Canyon below Grace Dam.

#### Fish Stranding Minimization Plan (Article 409)

The Fish Stranding Minimization Plan was completed as part of the Implementation Plan filed with FERC May 28, 2004. An order modifying and approving the plan was issued by FERC on March 7, 2005. The plan describes measures and agency consultation to minimize potential fish stranding resulting from release of recreation flows from the Grace Development. The Fish Stranding Minimization Plan was to be implemented in 2008, upon commencing scheduled recreation boating releases into Black Canyon, or during other times when high flows result in spill from Grace Dam. However, in 2007, the ECC began working to develop a ramp rate/fish stranding study to measure the direct impacts of downramps after whitewater releases. In 2008, FERC granted PacifiCorp's request to suspend Article 409 until the fish stranding study was completed. The Boater Flow Ramp Rate Study was completed during 2010 and a final report was submitted to FERC. The need to implement, change or request removal of Article 409, based on study results, was discussed with the ECC during a series of meetings in 2011. Per the requirements in a June 2, 2011 FERC Order, PacifiCorp prepared a report on the ECC's decision making regarding boater flows and the suspension of Article 409. This report was submitted to FERC on January 31, 2012 and included a recommendation to continue suspension of Article 409. The report also included the ECC's decision to use a down ramp rate of 1 foot per hour following boater flows. On May 18, 2012, the Final Agreement on Boater Flows was filed with FERC. This agreement included the ECC's recommendation to not reinstate Article 409. Continued suspension of the Article 409 Fish Stranding Minimization Plan was confirmed by FERC on October 17, 2012, in an issuance that confirmed PacifiCorp had complied with Ordering paragraph (b) of FERC's June 3, 2011 Order Approving Suspension of the Fish Stranding Minimization Plan.

#### Kackley Springs Plan (Article 410)

The Kackley Springs Plan was completed as part of the Implementation Plan filed with FERC May 28, 2004 and an order modifying and approving the Kackley Springs Plan was issued by FERC March 22, 2005. The Kackley Springs Plan was also discussed by the ECC as part of the Grace-Cove Site Plan. The Kackley Springs Plan proposes studies and monitoring to determine the effects of flow on Bonneville cutthroat trout and other aquatic resources. In 2006, the ECC awarded a habitat enhancement fund grant to a graduate student to investigate options to reconnect the Kackley Springs flow to the channel that crosses the Kackley Parcel. The ECC reviewed this report during 2008 and conducted a field review of the site during its July 2008 meeting. A conceptual plan was agreed to by the ECC to discontinue diversion of the spring directly into the Bear River and send the water down a longer route that can potentially be used by native fish for spawning. Habitat enhancement funding was approved for the project during 2009 (see Article 405, above) and the Kackley Springs Reroute Project was completed later that year. Noxious weed control took place and additional shrubs and willow stakes were planted during 2009, 2010 and 2012. This article is now complete; however, the ECC approved a project to raise the elevation in the main pond during the 2012 grant fund cycle. Future land management activities around the springs will be conducted in accordance with the Grace-Cove Site Plan.



Kackley Springs Bonneville cutthroat trout.

#### Dam Leakage Minimization Plan (Article 411)

The Dam Leakage Minimization Plan was completed as part of the Implementation Plan filed with FERC May 28, 2004 and approved December 13, 2004. This plan describes steps to measure leakage from Grace and Oneida dams. The measurement protocol was developed in consultation with the ECC, and dam leakage measurements were taken in October 2004. An order amending Article 408 (Minimum Flow Requirements) was issued by FERC on December 2, 2005 and included dam leakage in minimum flow requirements. No further action was needed regarding the Dam Leakage Minimization Plan during 2012.

#### Ramp Rate Requirements (Article 412)

The schedule for implementing new ramp rates, as measured downstream of the Soda and Oneida developments, was modified in the Implementation Plan approved by FERC December 13, 2004. New ramp rate requirements were implemented December 22, 2004. Ramp rates will continue in accordance with procedures described in the Operations and Compliance Plan filed with FERC December 22, 2004. Notification of annual maintenance activities and timeframes were given to the ECC by the environmental coordinator via email as reported for Article 408.

As described in the Settlement Agreement, Black Canyon ramp rates have been determined with the ECC, in consultation with PacifiCorp. Discussions regarding ramp rates began in April 2006, and continued through the end of 2007. During 2007, the ECC developed and reached consensus on a study plan to evaluate fish stranding in the Black Canyon following boater flow events, and in 2008 launched a three-year study to evaluate the effect of whitewater boating flow ramping rates on native fish. The third and final year of the study was completed during 2010 and the final report on the Black Canyon Boater Program Ramp Rate Study was submitted to FERC. This information was used by the ECC—along with Black Canyon Monitoring Study results and the final Boater Flow Water Quality Report—to help determine ramp rates and the future structure of the boater program. In 2011, the ECC determined that a 1 foot per hour ramp rate will be used for boater flows.

#### Water Quality Monitoring Plans (Article 413)

The 2007 Water Quality Monitoring Report for the Grace-Cove Development was submitted to IDEQ in January 2008. IDEQ then verbally informed PacifiCorp that water quality monitoring at Grace-Cove could be discontinued, two years before scheduled, as they found no indication of project contribution to exceedances of water quality criteria. A formal letter was received from IDEQ during 2009, signing off on Grace-Cove Water Quality Monitoring and the Oneida Water Quality Study.

A final Oneida Water Quality Monitoring Report was submitted to the IDEQ on April 6, 2007. The collection of data for this 18-month study was completed in October of 2005. During 2008, discussions

were held between PacifiCorp and IDEQ concerning the ability to determine project contributions to exceedances of water quality at the Oneida Project based on the results of the study. In 2009, agreement was reached with IDEQ that the Oneida Project does not significantly cause or contribute to exceedances of water quality standards.

During 2008, IDEQ requested water quality monitoring during boater flows in the Black Canyon. A study plan was developed by PacifiCorp and the IDEQ. This study plan was used during the 2008, 2009, and 2010 whitewater releases. 2010 Boater Flow water quality measurements were included in a final report with 2008 and 2009 results. This final Boater Flow Water Quality Report was submitted to FERC. During 2011, the ECC discussed exceedances of state water quality criteria during boater flow events during a series of meetings held to address boater flows. The Idaho Department of Environmental Quality will continue to collect water quality monitoring data during boater flow events in 2012, 2013 and 2014 to inform potential future management decisions.

#### Operations and Compliance Plan (Article 415)

PacifiCorp prepared a draft Operations and Compliance Plan and provided copies to the ECC and US Geological Survey (USGS) for review November 4, 2004. After a 30-day review period, the plan was finalized and filed with FERC on December 22, 2004. An order from FERC approving the Operations and Compliance Plan was issued April 7, 2005. Subsequently, based on operational issues identified during 2005, PacifiCorp suggested revisions to the plan regarding how minimum flows are measured during low-flow periods. These revisions were presented to the ECC for comment initially in November of 2005, and discussions continued through 2006. In 2007, a modification to the Operations and Compliance Plan regarding publishing of streamflow gage data by the USGS was presented to and accepted by the ECC. During 2008, the compliance point for Black Canyon minimum stream flow measurement was changed from the USGS gage below the Grace Dam to the reservoir elevation gage, a reservoir deadband, and calculated gate opening. An updated Operations and Compliance Plan, which includes updates on new stream flow gaging equipment, the change in compliance point at Grace Dam, operations directions for transition from minimum stream flow at Grace Dam to inflow, and publication of stream flow data and USGS gage maintenance and calibration will be submitted to FERC in 2013.

#### Recreation and Traffic Safety Plan (Articles 416/417)

The Recreation and Traffic Safety Plan was submitted to FERC on January 31, 2005. An order approving the plan was issued October 11, 2005.

During 2012, annual funding was provided to Caribou County for park maintenance, to Franklin County for law enforcement, and to BLM for Oneida campground maintenance. Annual dust abatement applications were made around the campgrounds and day-use area in Oneida Canyon.



Boaters prepare for a 2012 whitewater boater flow release below Grace Dam.

#### Boating Flow Release Plan (Article 418)

The Boating Flow Release Plan was completed as part of the Implementation Plan filed with FERC May 28, 2004. An order modifying and approving the Flow Release Plan was issued August 11, 2005. This plan describes measures to release whitewater boating flows from the Grace Dam for the purpose of whitewater recreation. During 2007, plans to install slide gates to facilitate whitewater releases were completed and submitted to FERC. In 2008, Grace Dam was modified by the installation of the spill gates, which are used to facilitate whitewater releases. A schedule of 2012 whitewater boating flows was prepared as required and submitted to the ECC and FERC.

#### **Boating Flow Release Schedule (Article 419)**

The ECC developed a Black Canyon Monitoring Plan (Article 407) to document the effects to aquatic resources of flow releases from the Grace Dam for whitewater recreation in the Black Canyon reach of the Bear River. This six-year study started in 2005 and concluded in 2010. It collected data over three baseline years without whitewater releases and for three years with releases. Flow releases during the second three years were triggered by river inflow. In addition to this study, in 2007 the ECC developed a ramp rate study plan to evaluate fish stranding over three years and use this information, along with

the six-year Black Canyon Monitoring Study, to make future decisions concerning ramp rates and whitewater boater program structure.

During fall of 2011, a series of three ECC work sessions were held to discuss study results that included the six-year monitoring report, the fish stranding report, water quality, and the timing and schedule of future boater flows. A report of these discussions was submitted to the FERC on January 31, 2012. This report included the Draft Agreement for Boater Flows: Extended Study Period & Adaptive Management and a commitment to follow up with FERC 45 days after the agreement was finalized. According to the terms of the Agreement for Boater Flows in the Black Canyon: Extended Study Period and Adaptive Management developed at these meetings, during the extended study period (2012 – 2014), four weekends of scheduled boater flows will be released between April 1 and June 5. A down ramp rate of 1 foot per hour will be used. The Article 409 Fish Stranding Minimization Plan will remain suspended. Talks continued during early 2012, resulting in final ECC approval on April 18, 2012 of the agreement and associated study plans to be implemented by IDFG and IDEQ for monitoring of water quality and fisheries during the extended study period. The agreement was implemented for the 2012 boater session. Three two-day whitewater boater flow events and one three-day event were provided on April 28 and 29; May 5 and 6; May 19 and 20; and June 1, 2 and 3, 2012.

The Final Agreement for Black Canyon Boater Flows: Extended Study Period & Adaptive Management was submitted to FERC on May 18, 2012. FERC responded on October 17, 2012, that PacifiCorp had fulfilled consultation and reporting requirements as required in FERC's June 3, 2011, Order Approving Suspension of Fish Stranding Minimization Plan under Article 409.

#### Oneida Operations Regime (Article 420)

The Oneida Operations Regime was completed as part of the Implementation Plan filed with FERC May 28, 2004. An order approving the operational regime was issued August 17, 2005. This plan describes the operational regime designed to minimize the frequency of river level fluctuations below the Oneida powerhouse. Under this plan, when water is available, flows below the Oneida powerhouse will be greater than 900 cfs between Memorial Day and Labor Day, as described in the Operations and Compliance Plan filed with FERC December 22, 2004. During 2012, recreation flows were provided in relation to required irrigation releases. During the period June 18 to September 8, high irrigation demand resulted in flows above 900 cfs in the Oneida Narrows reach. The Oneida Development Water Year 2012 Operations Report was filed with IDEQ and is being submitted to FERC with this annual report.

#### **Boating Flow Forecasting Plan (Article 421)**

The Boating Flow Forecasting Plan was completed as part of the Implementation Plan filed with FERC May 28, 2004. An order modifying and approving Flow Forecasting Plan was issued August 17, 2005. This plan describes measures to forecast and announce whitewater boating flows for each year beginning in 2008.

A boater flow schedule was developed as required in 2012 in consultation with American Whitewater after PacifiCorp provided the 2012 water year forecast. The schedule was provided to the ECC for review and submitted to FERC. The schedule of flows was posted on the PacifiCorp website and information was provided on the Flow Phone. Nine boater flow releases were provided over four weekends in 2012.

The terms of the ECC's Agreement for Black Canyon Boater Flows: Extended Study Period and Adaptive Management will be implemented during 2012 – 2014. The agreement requires four weekends of scheduled flows between April 1 and June 5, a ramp rate of 1 foot per hour, and continued suspension of Article 409. PacifiCorp will provide the flow forecast, develop a schedule with American Whitewater and post the schedule on the Bear River website and Flow Phone. The schedule will be provided to the ECC for review and submitted to the FERC.

### Website and Flow Phone Report (Article 422)

PacifiCorp's existing Flow Phone was updated and a Bear River Implementation website (<a href="http://www.pacificorp.com/es/hydro/hl/br.html#">http://www.pacificorp.com/es/hydro/hl/br.html#</a>) was created in 2004. This website and toll-free number (1-800-547-1501) was reported to FERC in a December 30, 2004 letter. FERC issued a letter approving the website and Flow Phone on January 14, 2005. In addition to river flow information, the website provides ECC meeting notes, reports, and other documents related to implementation of the license. The website and Flow Phone were maintained during 2012.

#### Historic Properties Management Plan (Article 423)

The Historic Properties Management Plan (HPMP) was completed in early 2005 and filed with FERC on March 29, 2005. This HPMP was then withdrawn to allow the preparation of a revised plan for submittal to the Idaho State Historic Preservation Office. The revised plan was intended to address the SHPO's comments on the previous draft. Additional comments were received from the SHPO in 2007 and a revised HPMP was submitted to FERC in July 2007. During 2008, FERC issued an order accepting the HPMP and directing PacifiCorp to begin implementation. PacifiCorp prepared and presented cultural resource training to all Bear River operations staff in 2009, 2010, 2011, and 2012. Interpretive panel artwork that was finalized during 2011 was manufactured and installed in 2012, except those covering Native American use of the area. Eight signs total were installed that covered historical information on the Grace, Cove and Oneida developments in addition to Doc Kackley, the Oneida Plant Disaster, and Bonneville cutthroat trout. A consultation meeting and field trip was held with the Shoshone Bannock Tribe concerning traditional cultural properties and interpretive signs. PacifiCorp will continue to work with the tribes on Native American interpretive signs. The 2011 annual report on HPMP activities was submitted to FERC prior to the January 22, 2012 deadline.

### Land Management Plan (Article 424), which includes Shoreline Buffer Zone Plan (Article 425), and Cove Bypass Reach Fencing Plan (Article 426)

The Land Management Plan (LMP) was filed with FERC January 31, 2005. Included in the LMP are the Shoreline Buffer Zone Plan and the Cove Fencing Plan. The LMP has specific detail regarding implementation of new land management procedures in five site plans. These site plans were to be completed (written) within 5 years after the LMP is approved, and were prioritized as follows: Grace-Cove, Oneida, Soda, Grace Dam, and Last Chance. During 2008, the ECC agreed to incorporate the Grace Dam and Last Chance site plans into one document, reducing the number of site plans to four. Implementation of the site plans must be completed by 10 years after the LMP is approved.

The first site plan, for the Grace-Cove area, was completed and reviewed by the ECC in 2005. Most of the implementation scheduled in the Grace-Cove Site Plan was completed in 2005 and 2006, the remainder was finished in 2007—including revised leases, final edits to monitoring forms, and revisions based on Cove decommissioning. Some remaining cross fencing no longer needed in the Grace-Cove site plan area was removed in 2012 and fence repair and maintenance was conducted. The Oneida Site Plan was drafted and reviewed by the ECC in 2006. The plan was finalized in 2007, but revisions were made during 2008. Implementation actions for Oneida were completed in 2007 and 2008 including installation of cattle exclusion fencing and boundary markers along property lines not fenced. Remaining interior cross fencing was removed in Oneida Canyon during 2010 and 2011. Fence repair and maintenance was conducted during 2012. The Soda Site Plan was completed and reviewed by the ECC during 2008 and implementation actions were substantially completed during 2008, including installation of boundary markers and cattle exclusion fencing, marking of expanded reservoir buffer areas, and seeding of approximately 130 acres with native grass in new reservoir buffer areas. Agricultural leases were modified to prohibit grazing and to allow for the reduction in areas set aside for reservoir buffers. The Soda Site Plan was finalized in 2009. Most of the interior abandoned cross fencing was removed in 2011 from the Soda Site Plan area. Some remaining cross fencing was removed in 2012. The Grace Dam and Last Chance Site Plan was finalized during 2010. Implementation actions completed at Grace Dam and Last Chance include installation of property boundary markers and cattle exclusion fencing where needed. An agricultural field adjacent to the Grace Forebay and former cattle feeding areas at Grace Forebay and Last Chance were seeded with native grass, abandoned interior fences were removed from the Grace and Last Chance properties, and two cattleguards were installed on the dirt road at Last Chance to exclude cattle from the river. Noxious weed control activities were performed in all areas in 2012 as required in the site plans. The Cove Buffer shoreline fence was monitored as required during 2012. Monitoring forms are included in Appendix C of this report. Maintenance needs were noted and will be completed during 2013. Monitoring reports for Grace-Cove, Oneida, Soda, and Grace Dam and Last Chance site plans are included in Appendix B, D, E and F of this report, respectively. Work planned for 2013 includes continuing to monitor vehicular trespass issues at Soda and address as needed, noxious weed control, and addressing minor issues noted during the 2012 Compliance and Performance Tracking monitoring.

As referenced above, a minor update of the LMP was completed in consultation with the ECC in 2011, as allowed in the original 2005 LMP, Section 2.4. This update was made necessary by the decommissioning of the Cove Project in 2006, completion of the site plans in 2010, and installation of measures to protect lands within the FERC boundary being placed at the outer PacifiCorp property boundaries, collectively. The updated LMP was submitted to FERC with the 2011 annual report of implementation activities.

### Expanded FERC Project Boundary (Article 427)

Planning for the expanded FERC project boundary was included in the preparation of the Land Management Plan and the Recreation and Traffic Safety Plan. A modified schedule for completion of the survey and preparation of a new Exhibit G was included in the Implementation Plan. New and Revised Exhibit G drawings were filed with FERC August 17, 2005 under Article 202 and 427. An order approving revised Exhibit G Drawings and revising federal acreage was issued October 13, 2005. No action was taken in regard to the Expanded FERC Project Boundary during 2012, although future actions may be necessary based on the 2011 updated LMP.

# 3.1.2 Work Completed for Cove Decommissioning Site (Order Amending License and Revising Annual Charges [62,205])

The FERC issued the Cove Decommissioning Order May 23, 2006, and the development, including Cove Dam and the mile-long flume, was removed in the summer of 2006. After removal of the structures, work to stabilize and reclaim the area was completed in late fall of 2006, and 2009 was the final year of monitoring required by the US Army Corps of Engineers permit. All required actions are complete.

### 3.2 Work Anticipated in 2013

This section outlines work anticipated for license implementation and compliance during 2013. As noted in section 3.0, an implementation schedule for 2013 is included in Appendix H of this report. The 2013 implementation schedule updates and replaces the implementation schedule filed with the Implementation Plan in 2004, and the schedule included in the 2011 annual report.

- File 2013 Annual Report, including the Oneida Development Water Year 2012 Operations Report.
- Continue collaboration with stakeholders through ECC meetings held every other month (or more frequently, as needed).
- Make conservation hatchery payment to IDFG.
- Continue the Habitat Enhancement Program Subcommittee to evaluate projects in March 2013 and present recommendations to the ECC for approval in April 2013. Continue to monitor habitat enhancement projects (per Appendix G).

- Continue the Land and Water Acquisition Program Subcommittee to evaluate projects as they are presented during the remainder of the year.
- Continue to document required minimum flows.
- Provide PacifiCorp's annual maintenance schedule to the ECC before April 2013, consult with ECC in emergencies, as practical.
- Continue to implement the Agreement for Black Canyon Boater Flows: Extended Study Period and Adaptive Management. This will require four weekends of flows between April 1 and June 5, a 1 foot per hour down ramp rate, and continued suspension of Article 409. PacifiCorp will provide the flow forecast, develop a schedule with American Whitewater, and post the schedule on the Bear River website and Flow Phone. IDEQ will continue to collect water quality monitoring data during boater flow events in 2012 through 2014 to inform potential future management decisions. IDFG will implement a fisheries study plan during the 2012 to 2014 timeframe.
- Document proposed changes to the Operations and Compliance Plan and file with FERC after ECC review.
- Make annual payments to Caribou County, BLM, and Franklin County Sheriff; implement dust abatement measures on Oneida Road; and maintain signs and recreation sites.
- Submit 2013 whitewater boater flow schedule to FERC.
- Submit annual Oneida Operations Report to IDEQ.
- Maintain website and Flow Phone.
- Continue to follow the Historic Preservation Management Plan (HPMP) guidance. Continue to work with Tribes on Native American interpretive signs. Submit annual report on HPMP activities in January 2013.
- Update Oneida and Grace-Cove site plans for consistency with the 2011 Revised Land Management and Buffer Zone Plans.
- Continue monitoring as required for the Grace-Cove, Oneida, Soda, and Grace Dam and Last Chance site plans. Take corrective actions as needed.

- Treat noxious weeds.
- Conduct ongoing maintenance of fences, gates, and boundaries in all site plan areas.
- Maintain Cove buffer shoreline fence, per Art. 426
- Continue to monitor vehicle trespass issues at Soda and address as needed. Address any other minor compliance issues noted during 2012 monitoring efforts.

## 4.0 Funding

This section presents an accounting to the end of calendar year 2012 of the funding obligations for Bear River Settlement Agreement and new license. Funding obligations noted as complete in previous annual reports are not included.

PacifiCorp
Bear River Implementation Projects
Oneida Campground Funding SA 3.4.1.1

BRI-ONEIDA	_				
Posting Date	Invoice Amount (Debit)	Contract	Credits	Balance	Notes
Jan 2004 Begir	<u>'</u>	Contract	\$10,170.00	Balance	Notes
12/8/2004	\$10,000.00	BLM	ψ10,170.00	\$170.00	
12/0/2004	Ţ10,000.00	BLIVI		<b>7170.00</b>	
2004 Interest	Credit		\$1.00	\$171.00	
2005 Funding			\$10,375.00	\$10,546.00	
12/20/2005	\$10,000.00	BLM		\$546.00	
2005 Interest	Credit		\$7.00	\$553.00	
2006 Funding	<u></u>		\$10,762.00	\$11,315.00	
11/30/2006	\$11,318.00	BLM		-\$3.00	
2007 Funding			\$11,135.00	\$11,132.00	
5/30/2007	\$11,132.00	BLM	+ /	\$0.00	
2008 Funding			\$11,460.46	\$11,460.46	
6/21/08	\$11,460.46	BLM		\$0.00	
2009 Funding			\$11,746.97	\$11,746.97	
5/7/2009	\$11,746.97	BLM		\$0.00	
2010 Funding			\$11,841.13	\$11,841.13	
9/29/2010	\$11,841.13	BLM	, ,,,	\$0.00	
2011 Funding			\$11,977.25		
7/1/2011	\$11,977.25	BLM	. , .	\$0.00	
2012 Funding			\$12,278.28		
6/15/2012	\$12,278.28	BLM	, , , , , , , , , , , , , , , , , , , ,	\$0.00	

PacifiCorp
Bear River Implementation Projects
Oneida Law Enforcement SA 3.4.1.4
RRI-LAWENE

BRI-LAWENF					
Posting Date	Invoice Amount (Debit)	Contract	Credits	Balance	Notes
Jan 2004 Begi	nning Balance		\$3,051.00		
2004 Interest	Credit		\$13.00	\$3,064.00	
2005 Funding			\$3,113.00	\$6,177.00	
2/15/2005	\$3,000.00	Franklin County		\$3,177.00	2004 payment
2005 Interest	L Credit		\$43.00	\$3,220.00	
2006 Funding			\$3,229.00	\$6,449.00	
7/31/2006	\$6,393.00	Franklin County		\$56.00	2005 & 2006 payments
2006 Interest	Credit		\$1.36	\$57.36	
2007 Funding			\$3,340.00	\$3,397.36	
5/8/2007	\$3,397.36	Franklin County		\$0.00	
2008 Funding			\$3,438.14	\$3,438.14	
8/25/2008	\$3,438.14	Franklin County		\$0.00	
2009 Funding			\$3,530.82	\$3,530.82	
10/1/2009	\$3,530.82	Franklin County		\$0.00	
2010 Funding	1		\$3,552.34	\$3,552.34	
9/30/2010	\$3,552.34	Franklin County		\$0.00	
2011 Funding			\$3,593.17	\$0.00	
8/16/2011	\$3,593.17	Franklin County		\$0.00	
2012 Funding			\$3,683.48		
6/15/12	\$3,683.48	Franklin County		\$0.00	

PacifiCorp
Bear River Implementation Projects
Caribou County Recreation 3.4.2
315936

313930					
Posting Date	Invoice Amount (Debit)	Contract	Credits	Balance	Notes
Jan 2004 Begini	ning Balance		\$3,051.00		
12/8/2004	\$3,000.00	Caribou County		\$51.00	
2004 Interest C	redit		\$0.22	\$51.22	
2005 Funding	T		\$3,113.00	\$3,164.22	
2005 Interest C	redit		\$42.70	\$3,206.92	
2006 Funding	I		\$3,229.00	\$6,435.92	
7/24/2006	\$6,393.00	Caribou County		\$42.92	2005 and 2006 funding + int. and esc.
2006 Interest 6			Ć1.00	Ć42.02	
2006 Interest C	realt		\$1.00 \$3,340.00	\$43.92	
2007 Funding 5/23/2007	\$3,383.92	Caribou County	\$3,340.00	\$3,383.92 \$0.00	
3/23/2007	\$3,363.32	Caribou County		\$0.00	
2008 Funding			\$3,438.14	\$3,438.14	
9/10/2008	\$3,438.14	Caribou County		\$0.00	
2009 Funding			\$3,530.82	\$3,530.82	
10/23/2009	\$3,530.82	Caribou County		\$0.00	
2010 Funding			\$3,552.34	\$3,552.34	
12/23/2010	\$3,552.34	Caribou County		\$0.00	
2011 Funding			\$3,593.77	\$0.00	
7/1/2011	\$3,593.77	Caribou County		\$0.00	
2012 Funding			\$3,683.48		
6/15/2012	\$3,683.48	Caribou County		\$0.00	

PacifiCorp Bear River Implementation Projects Conservation Hatchery Program SA 3.1.3 315924

313324					
Posting Date	Invoice Amount (Debit)	Contract	Credits	Balance	Notes
Dec 22, 2011			\$119,772.47		2011 Funding
2011 Interest					
Credit			\$5.00	\$119,777.47	
4/25/2012	\$119,772.47	IDFG 2011 Funding		\$5.00	
2012 Funding [	Dec. 22, 2012		\$122,766.78	\$122,771.78	_

PacifiCorp Bear River Implementation Projects Habitat Enhancement

315213				T	
	Invoice Amount				Notes
Posting Date	(Debit)	Contract	Credit	Balance	(Grant Year – Project Name)
Jan 2005 Beginn	ning Balance		\$173,271.00		
9/12/2005	\$46,000.00	Bear Lake Soil		\$127,271.00	2005 Alleman Feed Lot
11/22/2005	\$1,986.20	McGregor		\$125,284.80	2005 McGregor Fence
	\$47,986.20				2005 Billing Total
2005 Interest Ci	redit		\$1,691.00	\$126,975.80	
2006 Funding	1		\$179,732.00	\$306,707.80	
1/17/2006	\$9,999.00	Geoengineers		\$296,708.80	2005 Cottonwood & Cub Creeks
3/30/2006	\$90,001.00	Trout Unlimited		\$206,707.80	2005 Cottonwood & Cub Creeks
9/11/2006	\$10,000.00	Utah State		\$196,707.80	2006 Kackley Springs
11/1/2006	\$47,000.00	Trout Unlimited		\$149,707.80	2006 Cub River Phase II
11/1/2006	\$12,000.00	Trout Unlimited		\$137,707.80	2006 Ovid Irrigation Diversion
11/17/2006	\$3,088.71	Vadnais Fencing		\$134,619.09	2004 Cove Bypass Reach Fencing
12/31/2006	\$2,810.80	Vadnais Fencing		\$131,808.29	2005 Cove Bypass Reach Fencing
12/13/2006	\$3,787.79	Vadnais Fencing		\$128,020.50	2006 Cove Bypass Reach Fencing
12/14/2006	\$16,000.00	South Liberty Irrig. & Manuf.		\$112,020.50	2006 Liberty Creek Diversion Screens & Weir
	\$194,687.30				2006 Billing Total
2006 Interest Ci	redit		\$2,728.00	\$114,748.50	
2007 Funding			\$185,950.00	\$300,698.50	
1/5/2007	\$523.11	Purchase card		\$300,175.39	2006 Cove Bypass Fencing
2/1/2007	\$30,000.00	USDI-BOR		\$270,175.39	2006 Alleman Lower Diversion on Skinner Cr. paid in full
2/8/2007	\$25,000.00	Bear Lake County Road		\$245,175.39	2006 Nounan Rd. Crossing on Skinner Cr. paid in full
6/29/2007	\$24,000	Trout Unlimited		\$221.175.39	2007 Georgetown Hydro USFS paid in full
8/9/2007	\$6,275.40	Vadnais		\$214,899.99	2006 Harris Spring Complex
8/23/2007	\$1,041.77	Vadnais		\$213,858.22	2006 Harris Spring Complex
8/29/2007	\$7,997.63	KCA		\$205,860.59	2007 Harris Spring Complex
10/4/2007	\$664.00	D. Bolin		\$205,196.59	2007 Trout & Whiskey Cr. Plan
10/4/2007	\$21,000.00	Caribou-Targhee		\$184,196.59	2007 Eight Mile, North Canyon, Midland – paid in full
10/17/2007	\$25,000.00	Bear Lake Soil and Water		\$159,196.59	2007 Bunderson – paid in full
			<u>//</u> 3		

43

	Invoice Amount				Notes
Posting Date	(Debit)	Contract	Credit	Balance	(Grant Year – Project Name)
					2006 Cove Bypass Reach
12/19/2007	\$2005.50	Electrical Consultants		\$157,191.09	Fencing
42/40/2007	6226 70	D. DIi		6456.064.30	2007 Trout & Whiskey Cr
12/19/2007	\$226.79	D. Bolin		\$156,964.30	Vegetation Plan
	\$143,734.20				2007 Billing Total
2007 Interest Ci	redit		\$3,763.00	\$160,727.30	
	realt		\$191,390.00	\$352,117.30	
2008 Funding	¢100.05	Dr. Factors	\$191,590.00		2007 Clogg Eich Fooding Timors
1/4/2008	\$190.95	Dr. Fosters		\$351,926.35	2007 Clegg Fish Feeding Timers
2/20/2008	\$16,000.00	Kent Clegg		\$335,926.35	2007 Whiskey and Trout Creek Laef Wallen
10/29/2008	\$20,000.00	Laef Wallen		\$315,926.35	
11/13/2008	\$40,000.00	Blaire Mathews		\$275,926.35	2007 BR Mathews Ranch LLC
11/24/2008	\$25,000.00	Caribou County		\$250,926.35	2008 Creek Rd Culvert Bailey Cr.
12/18/2008	\$21,845.00	Laurie Harris		\$229,081.35	2007 Harris Spring Complex
	\$123,035.95				2008 Billing Total
2008 Interest Ci	redit		\$2,932.00	\$232,013.35	
2009 Funding			\$196,548.76	\$428,562.11	
1/0/2000	¢10.024.50	John Bushman		Ć417 727 C1	2000 Stauffor Crook
1/9/2009	\$10,824.50	John Bushman	¢c 267 41	\$417,737.61	2008 Stauffer Creek
1/22/2009	¢2 220 0F	From Broodstock Fund	\$6,267.41	\$424,005.02	From Broodstock To Habitat  2008 Stauffer Creek Bushman
5/20/2009	\$3,239.85	John Bushman		\$420,765.17	
5/21/2009	\$2,495.00	John Bushman		\$418,270.17	2008 Stauffer Creek Bushman
6/4/2009	\$24,000.00	Kent Clegg		\$394,270.17	2007 Whiskey and Trout Creek
7/7/2009	\$6,890.00	Conservation Seeding and Trout Unlimited		\$387,380.17	2009 Alexander Shrub Planting
7/17/2009 7/20/2009	\$85,000.00 \$7,500.00	Dan Keetch		\$302,380.17 \$294,880.17	2008 Cub River Irrigation Upper 2009 Dan Keetch Pump Screen
8/28/2009	\$46,000.00	Franklin Soil & Water Cons.		\$248,880.17	2009 Battle and Mink Creek 6
9/1/2009	\$24,128.60	John Bushman		\$224,751.57	2009 Stauffer Creek
					2007 Harris Spring complex old
10/1/2009	\$464.39 \$515.70	Providia Granite Seed		\$224,287.18 \$223,771.48	2009 Kackley Springs - Native
	_			\$221,243.98	
10/14/2009 11/17/2009	\$2,527.50 \$2,887.50	KCA Utah Conservation Corp		\$221,243.98	2009 Kackley Springs - Upper 2009 Kackley Springs - Willow
		•			
11/23/2009	\$1,924.44	Providia		\$216,432.04	2007 Harris Spring complex 2009 Kackley Springs - Native
12/7/2009	\$2,205.00	Providia		\$214,227.04	Grass Seeding
12/17/2009		USFWS Partners Program	\$8,320.00	\$222,547.04	2009 Alexander Shrub Planting
12/17/2009	\$10,500.00	Trout Unlimited		\$212,047.04	2009 Trout Unlimited Screen
12/22/2009	\$14,000.00	IDFG		\$198,047.04	2008 Screen Tender \$14k
	\$245,102.48				2009 Billings

	Invoice Amount				Notes
Posting Date	(Debit)	Contract	Credit	Balance	(Grant Year – Project Name)
2009 Interest Cr	edit		\$246.00	\$198,293.04	
2010 Funding			\$197,746.84	\$396,039.88	
4/7/2010	\$22,397.50	Mathews Ranch LLC		\$373,642.38	2007 & 2008 Bear River
5/6/2010	\$2,946.04	Caribou National Forest		\$370,696.34	2009 Invasive Species Signage
6/1/2010	\$6,842.12	Conservation Seeding and		\$363,854.22	2010 Alexander Shrub Planting
6/7/2010	\$45,000.00	Trout Unlimited		\$318,854.22	2010 Georgetown Creek
7/14/2010	\$1,958.62	Jensen Lumber Co.		\$316,895.60	2009 Bailey Creek Spring
7/30/2010	\$1,020.20	Allred Restoration		\$315,875.40	2010 Kackley Springs Flow
8/2/2010	\$15,000.00	BLM		\$300,875.40	2010 Oneida Narrows Riparian
9/13/2010	\$2,575.77	Jensen Lumber Co.		\$298,299.63	2009 Spring Exclusion Fencing
9/23/2010	\$5,000.00	Trout Unlimited		\$293,299.63	2010 Cub River Telemetry
9/23/2010	\$12,000.00	State of Idaho		\$281,299.63	2010 Screen Tender
9/29/2010	\$576.48	Jensen Lumber Co.		\$280,723.15	2009 Midnight Mountain Spring
10/1/2010	\$3,619.43	R2 Resource Consultants		\$277,103.72	2010 Kackley Springs Exclusion
11/4/2010	\$25.30	PacifiCorp MasterCard		\$277,078.42	2010 Kackley Springs Exclusion
11/5/2010	\$8,218.85	R2 Resource Consultants		\$268,859.57	2011 Kackley Springs Exclusion
11/9/2010	\$1,800.95	Providia		\$267,058.62	2010 ECC Funded Weed Control
11/9/2010	\$2,617.00	Bushman		\$264,441.62	2008 Stauffer Creek Bushman
12/3/2010	\$1,970.00	Providia		\$262,471.62	2010 Alexander Shrub Planting
12/20/2010	\$15,550.20	Partner Steel Co. Inc.		\$246,921.42	2010 Kackley Springs Exclusion
12/20/2010	\$402.60	R2 Resource Consultants		\$246,518.82	2010 Kackley Springs Exclusion
12/20/2010	\$1,031.76	Welder PacifiCorp		\$245,487.06	2010 Kackley Springs Exclusion
12/24/2010	\$6,865.00	KCA		\$238,622.06	2010 Kackley Springs Exclusion
12/29/2010	\$4,647.53	R2 Resource Consultants		\$233,974.53	2009 Oneida Fish Passage
12/29/2010	\$757.50	R2 Resource Consultants		\$233,217.03	2010 Kackley Springs Exclusion
	\$162,822.85				2010 Billings
2010 Interest Cr	edit		\$13.00	\$233,230.03	
2011 Funding			\$200,020.02	\$433,250.05	
1/27/2011	\$55,000.00	BLSWCD		\$378,250.05	2010 Paris Creek, Roy and Max
2/11/2011	\$6,608.96	R2 Resource Consultants		\$371,641.09	2010 Oneida Narrows Fish
2/11/2011	\$26,400.00	Kent Clegg		\$345,241.09	2010 Whiskey Creek Riparian
2/17/2011	\$3,500.00	Trout Unlimited		\$341,741.09	2010 Screen Repair at Cub and Cottonwood Creeks
3/9/2011	\$17,602.50	Blair Mathews		\$324,138.59	2007 & 2008 Bear River
4/18/2011	\$9,131.64	R2 Resource Consultants		\$315,006.95	2010 Oneida Narrows Fish
4/22/2011	\$21,541.84	R2 Resource Consultants		\$293,465.11	2010 Oneida Narrows Fish
4/22/2011	\$8,005.00	Oasis		\$285,460.11	Black Canyon Monitoring Final
5/3/2011	\$11,021.07	R2 Resource Consultants		\$274,439.04	2010 Oneida Narrows Fish
5/6/2011		Sales Tax on PO	\$394.55	\$274,833.59	

	Invoice Amount				Notes
Posting Date	(Debit)	Contract	Credit	Balance	(Grant Year – Project Name)
5/11/2011		USFWS Partners	\$5,804.84	\$280,638.43	USFWS Partners Grant Funds for Alexander Shrub Planting
5/18/2011	\$27,000.00	Marv. Anderson		\$253,638.43	2009 Marv Anderson 8 Mile
6/6/2011	\$1,577.44	R2 Resource Consultants		\$252,060.99	2010 Oneida Narrows Fish
6/20/2011	\$2,005.23	R2 Resource Consultants		\$250,055.76	2010 Oneida Narrows Fish
7/1/2011	\$22,000.00	State of Idaho		\$228,055.76	2011 Screen Tender \$12k and Lawrence Fox North Hoops
7/1/2011	\$5,000.00	Sagebrush Steppe		\$223,055.76	Baseline Inventory of Christensen Conservation
7/25/2011	\$2,705.15	R2 Resource Consultants		\$220,350.61	2010 Oneida Narrows Fish
8/15/2011	\$4,134.00	R2 Resource Consultants		\$216,216.61	2010 Oneida Narrows Fish
8/15/2011	\$25,000.00	Trout Unlimited		\$191,216.61	2011 Cub River Fish Ladder
8/31/2011	\$5,699.72	Providia Management		\$185,516.89	2011 Kackley Springs Noxious
9/14/2011	\$1,450.00	KCA Construction Inc.		\$184,066.89	2011 Repairs at Harris Spring
10/6/2011	\$53.95	Caribou National Forest		\$184,012.94	2009 Invasive Species Signage
	\$255,436.50				
2011 Interest 0	Credit		\$7.00	\$184,019.94	
2012 Funding			\$205,047.32	\$389,067.26	
2/27/2012	\$3,300.00	Ultra Air		\$385,767.26	2011 Whiskey Creek/Clegg
5/21/2012	\$5,413.67	Oregon RFI		\$380,353.59	2012 Black Canyon Fish Tracking
5/25/2012	\$12,000.00	IDFG		\$368,353.59	2012 Screen Tender
7/31/2012	\$11,000.00	KCA		\$357,353.59	2012 Kackley Fish Pond Dike
8/2/2012	\$4,758.53	KCA		\$352,595.06	2012 Harris Spring Repair
8/2/2012	\$1,225.00	KCA		\$351,370.06	2012 Harris Spring Repair
8/27/2012	\$2,460.00	Trout Unlimited		\$348,910.06	2012 Black Canyon Fish Tracking
9/5/2012	\$34,000.00	Bear Lake Soil and Water		\$314,910.06	2012 Ovid Cr. Corral Relocation
9/24/2012	\$26,002.00	Streamside Environmental		\$288,908.06	2012 Stauffer& Spring Sediment
10/2/2012	\$10,000.00	USFS		\$278,908.06	2011 BCT Return Monitoring
10/3/2012	\$12,126.00	Streamside Environmental		\$266,782.06	2012 Stauffer& Spring Sediment
10/9/2012	\$10,000.00	GE Gibson Enterprises		\$256,782.06	2012 Black Canyon Cleanup
	\$132,285.20				
2012 Interest			\$0.00	\$256,782.06	To be calculated
2013 Funding			\$210,146.04	\$466,928.10	
	1				
	Outstanding Grant				
FUTURE	\$15,000.00			\$451,928.10	2011 Cottonwood Screen Design
FUTURE	\$1,931.00			\$449,997.10	2011 USGS BR Trib Sediment
FUTURE	\$23,027.00			\$426,970.10	2011 Tingey Corral Relocation
FUTURE	\$14,000.00			\$412,970.10	2011 Whiskey Cr Match to

Posting Date	Invoice Amount (Debit)	Contract	Credit	Balance	Notes (Grant Year – Project Name)
FUTURE	\$39,000.00			\$373,970.10	2012 Cottonwood Cr. Screen
FUTURE	\$326.33			\$373,643.77	20112 Black Canyon Fish
FUTURE	\$29,000.00			\$344,643.77	2012 Hansen Fencing
FUTURE	\$1,516.47			\$343,127.30	2012 Harris Spring Repair
FUTURE	\$5,000.00			\$338,127.30	2012 Smith BR Fencing
FUTURE	\$20,000.00			\$318,127.30	2012 Stauffer&Spring Fencing
FUTURE	\$15,000.00			\$303,127.30	2012 Trout Creek

PacifiCorp
Bear River Implementation Projects
Land and Water Acquisition SA 3.1.5

Notes	315212					
Posting Date   Openity   Contract						
Jan 2005 Beginning Balance	Docting Date		Contract	Cradit	Ralanco	Notes
8/11/2005		,	Contract		balance	Notes
9/20/2005   \$817.00   \$FRCO   \$308,760.00   Gilbert Purchase Site Evaluation   \$20,505.00   \$20,505.00   \$20,505.00   \$20,505.00   \$20,505.00   \$312,928.00   \$20,505.00   \$312,928.00			Annraical & Financial Services	3311,203.00	\$300 577 00	Gilbert Purchase Appraisal
S2,505.00   S4,168.00   S312,928.00			• •			
2005 Interest Credit	3/20/2003		FLRCO		\$308,700.00	
Same	2005 Interest C			\$4.168.00	\$312 028 00	2003 Emmig Total
8/11/2006		reur				
10/20/2006   \$186,572.13   Caribou Land & Title   \$448,731.87   Gilbert Purchase 165 acres		\$495.00	Annraisal & Financial Services	\$322,871.00		Gilbert Purchase Appraisal
11/27/2006   \$2,730.75   Sagebrush Steppe   \$446,001.12   Gilbert Purchase Other Expense   \$189,797.88   \$2006 Interest   \$2006 Interest   \$10,202.28   \$456,203.40   \$2007 Funding   \$334,041.00   \$790,244.40   \$2007 Funding   \$334,041.00   \$790,244.40   \$2007 Funding   \$334,041.00   \$790,244.40   \$2007 Funding   \$334,041.00   \$790,244.40   \$2007 Gilbert/Kackley Site   \$772,702.40   \$2007 Gilbert/Kackley Site   \$371,0007   \$9,674.00   \$30,674.00   \$30,674.00   \$30,674.00   \$30,674.00   \$30,674.00   \$30,674.00   \$30,674.00   \$30,674.00   \$30,674.00   \$30,674.00   \$30,717   \$30,000.00   \$30,746.00		·	•			
\$189,797.88   \$10,202.28   \$456,203.40					. ,	
\$10,202.28   \$456,203.40	11/27/2000		Jagebrush Steppe		3440,001.12	·
\$334,041.00   \$790,244.40   Cove Reach Conservation   \$1/31/2007   \$18,542.00   Sagebrush Steppe   \$772,702.40   Easement Acquisition Costs   \$207 Gilbert/Kackley Site   \$1/31/2007   \$9,674.00   Sagebrush Steppe   \$762,028.40   Maintenance Costs   \$207 Gilbert/Kackley Site   \$1/31/2007   \$45,530.00   IDFG   \$716,498.40   Project   \$200 Gilbert Georgetown   \$200,000   State of Idaho   \$696,498.40   Summit WMA, McCammon add.   \$93,746.00   \$200 Funding   \$16,696.00   \$713,194.40   \$2007 Billing Total   \$313/2008   \$605.00   Sagebrush Steppe   \$1,056,430.40   2008 Kackley Site Maintenance   \$3/31/2008   \$43,000.00   Sagebrush Steppe   \$1,056,430.40   2008 Kackley Site Maintenance   \$1/29/2008   \$377,065.75   First American Title   \$636,337.65   Henderson CE Purchase   \$1/13/2008   \$13,000.00   Sagebrush Steppe   \$601,505.77   Henderson CE Purchase   \$455,502.63   \$208 Billing Total   \$7,699.00   \$609,204.77   \$2007 SSLT - Kackley Gilbert   Stewardship   \$2007 SSLT - Cove Stewardship   \$2008 Henderson Stewardship   \$2008 Henderson Stewardship   \$2008 Henderson Stewardship   \$2008 Henderson Stewardship   \$2007 SSLT - Cove Stewardship	2006 Interest	\$185,757.88		\$10 202 28	\$456.203.40	2000 Billing Total
1/31/2007   \$18,542.00   Sagebrush Steppe   \$772,702.40   Easement Acquisition Costs     1/31/2007						
1/31/2007	2007 Fulluling			3334,041.00	\$750,244.40	Cove Reach Conservation
1/31/2007   \$9,674.00   Sagebrush Steppe   \$762,028.40   Maintenance Costs	1/31/2007	\$18,542.00	Sagebrush Steppe		\$772,702.40	
Systate of Idaho   Systate of	. /2. /2.2.	40.074.00			4==========	' '
5/14/2007         \$45,530.00         IDFG         \$716,498.40         Project           3/19/2007         \$20,00.00         State of Idaho         \$696,498.40         2006 Grant for Georgetown Summit WMA, McCammon add.           2007 Interest Funding         \$16,696.00         \$713,194.40         2007 Billing Total           2008 Funding         \$343,814.00         \$1,057,008.40         2008 Kackley Site Maintenance           3/31/2008         \$605.00         Sagebrush Steppe         \$1,013,403.40         2008 Kackley Site Maintenance           3/31/2008         \$43,000.00         Sagebrush Steppe         \$1,013,403.40         2008 Grant for Exec. Director           10/29/2008         \$377,065.75         First American Title         \$636,337.65         Henderson CE Purchase           11/13/2008         \$13,000.00         Sagebrush Steppe         \$601,505.77         Henderson CE Purchase           12/18/2008         \$21,831.88         Sagebrush Steppe         \$609,204.77         Checked MJS 5.11.09           2009 Funding         \$353,081.60         \$962,286.37         Checked MJS 5.11.09           9/8/2009         \$156,451.00         Sagebrush Steppe         \$805,835.37         2008 Henderson Stewardship           9/8/2009         \$156,451.00         Sagebrush Steppe         \$805,835.37         2008 Henderson St	1/31/2007	\$9,674.00	Sagebrush Steppe		\$762,028.40	
\$20,00.00   \$20,	5/14/2007	\$45,530.00	IDFG		\$716,498.40	
\$93,746.00         2007 Billing Total           2007 Interest Funding         \$16,696.00         \$713,194.40           2008 Funding         \$343,814.00         \$1,057,008.40           3/31/2008         \$605.00         Sagebrush Steppe         \$1,056,430.40         2008 Kackley Site Maintenance           3/31/2008         \$43,000.00         Sagebrush Steppe         \$1,013,403.40         2008 Grant for Exec. Director           10/29/2008         \$377,065.75         First American Title         \$636,337.65         Henderson CE Purchase           11/13/2008         \$13,000.00         Sagebrush Steppe         \$623,337.65         Henderson CE Purchase           12/18/2008         \$21,831.88         Sagebrush Steppe         \$601,505.77         Henderson CE Purchase           2008 Interest Credit         \$7,699.00         \$609,204.77         2008 Billing Total           2009 Funding         \$353,081.60         \$962,286.37         Checked MJS 5.11.09           9/8/2009         \$156,451.00         Sagebrush Steppe         \$805,835.37         2008 Henderson Stewardship           12/11/2009         \$3,732.00         Sagebrush Steppe         \$802,103.37         Kackley Cove Monitoring/Maintenance 2009	- / - /				4	<u> </u>
\$16,696.00 \$713,194.40	3/19/2007		State of Idaho		\$696,498.40	
\$343,814.00   \$1,057,008.40					4	2007 Billing Total
\$\frac{3}{3}\text{1}/2008		unding				
3/31/2008				\$343,814.00		2000 1/2 1/2 5/2 14 1 2
10/29/2008   \$377,065.75   First American Title   \$636,337.65   Henderson CE Purchase		·				·
11/13/2008       \$13,000.00       Sagebrush Steppe       \$623,337.65       Henderson CE Purchase         12/18/2008       \$21,831.88       Sagebrush Steppe       \$601,505.77       Henderson CE Purchase         2008 Interest Credit       \$7,699.00       \$609,204.77         2009 Funding       \$353,081.60       \$962,286.37       Checked MJS 5.11.09         2007 SSLT – Kackley Gilbert Stewardship       2007 SSLT – Kackley Gilbert Stewardship         2007 SSLT – Cove Stewardship       2007 SSLT – Cove Stewardship         2008 Henderson Stewardship       2008 Henderson Stewardship         12/11/2009       \$3,732.00       Sagebrush Steppe       \$802,103.37       Kackley Cove Monitoring/Maintenance 2009						
12/18/2008         \$21,831.88         Sagebrush Steppe         \$601,505.77         Henderson CE Purchase           2008 Interest Credit         \$7,699.00         \$609,204.77           2009 Funding         \$353,081.60         \$962,286.37         Checked MJS 5.11.09           2009 Funding         \$353,081.60         \$962,286.37         Checked MJS 5.11.09           2007 SSLT - Kackley Gilbert Stewardship         \$2007 SSLT - Cove Stewardship           2007 SSLT - Cove Stewardship         \$805,835.37         2008 Henderson Stewardship           12/11/2009         \$3,732.00         \$agebrush Steppe         \$802,103.37         Maintenance 2009						
\$455,502.63         2008 Billing Total           2008 Interest Credit         \$7,699.00         \$609,204.77           2009 Funding         \$353,081.60         \$962,286.37         Checked MJS 5.11.09           2007 SSLT – Kackley Gilbert Stewardship         2007 SSLT – Kackley Gilbert Stewardship           2007 SSLT – Cove Stewardship         2007 SSLT – Cove Stewardship           9/8/2009         \$156,451.00         Sagebrush Steppe         \$805,835.37         2008 Henderson Stewardship           12/11/2009         \$3,732.00         Sagebrush Steppe         \$802,103.37         Maintenance 2009						
\$7,699.00   \$609,204.77	12/18/2008		Sagebrush Steppe		\$601,505.77	
\$353,081.60   \$962,286.37   Checked MJS 5.11.09				4		2008 Billing Total
2007 SSLT - Kackley Gilbert   Stewardship   2007 SSLT - Cove Stewardship   Kackley Cove Monitoring   Kackley Cove Monitoring   Kackley Cove Monitoring   Maintenance 2009   12/11/2009   \$3,732.00   Sagebrush Steppe   \$802,103.37   Maintenance 2009		redit		. ,		01 1 1110 5 11 00
Stewardship   2007 SSLT - Cove Stewardship   2007 SSLT - Cove Stewardship   2007 SSLT - Cove Stewardship   2008 Henderson Stewardship   2008 Henderson Stewardship   Kackley Cove Monitoring   Kackley Cove Monitoring   Maintenance 2009   2008 Henderson Stewardship   2009   2008	2009 Funding			\$353,081.60	\$962,286.37	Checked MJS 5.11.09
9/8/2009         \$156,451.00         Sagebrush Steppe         \$805,835.37         2008 Henderson Stewardship           12/11/2009         \$3,732.00         Sagebrush Steppe         \$802,103.37         Maintenance 2009						
12/11/2009 \$3,732.00 Sagebrush Steppe \$802,103.37 Kackley Cove Monitoring/ Maintenance 2009						2007 SSLT – Cove Stewardship
12/11/2009 \$3,732.00 Sagebrush Steppe \$802,103.37 Maintenance 2009	9/8/2009	\$156,451.00	Sagebrush Steppe		\$805,835.37	2008 Henderson Stewardship
	12/11/2009	\$3,732.00	Sagebrush Steppe		\$802,103.37	,
\$337,566.00 2009 Billing Total			,		•	2009 Billing Total

PacifiCorp
Bear River Implementation Projects
Land and Water Acquisition SA 3.1.5

315212					
Posting Date	Invoice Amount (Debit)	Contract	Credit	Balance	Notes
2009 Interest	Credit		\$776.00	\$63E 406 37	
2010 Funding			\$776.00	\$625,496.37	
	1		\$355,233.00	\$980,729.37	
2/2/2010	\$32,920.24	Sagebrush Steppe		\$947,809.13	Harris Easement Expenses and Wilde Appraisal
2/4/2010	\$35,500.00	Sagebrush Steppe		\$912,309.13	2009 Harris Stewardship Long Term Funding
2/4/2010	ψ33,300.00	Jugeon usin Steppe		ψ312,303.13	Henderson Monitoring Expenses
2/10/2010	\$1,940.00	Sagebrush Steppe		\$910,369.13	2009 and 2010
5/19/2010	\$304,683.50	Sagebrush Steppe		\$605,685.63	2010 Deep Creek Acquisition Costs
7/1/2010	\$10,206.50	Sagebrush Steppe		\$595,479.13	Deep Creek / Henderson Conservation Easement Management
7/30/2010	\$3,995.00	Providia		\$591,484.13	Weed Control at Kackley Preserve
8/23/2010	\$25,000.00	Sagebrush Steppe		\$566,484.13	Sagebrush Staff Support
9/23/2010	\$22,000.00	Sagebrush Steppe		\$544,484.13	Christensen Appraisal
	\$436,245.24				2010 Billings Total
2010 Interest	Credit		\$29.00	\$544,513.13	
2011 Funding			\$359,317.41	\$903,830.54	
1/11/2011	\$7,520.00	Sagebrush Steppe		\$887,104.10	Christensen Survey
1/25/2011	62.045.00	Carabayah Chana		¢004 000 40	Christenson Level
1/26/2011	\$3,015.00	Sagebrush Steppe		\$884,089.10	Christensen Legal
8/15/2011	\$25,000.00	Sagebrush Steppe		\$859,089.10	Sagebrush Staff Support June 2011 to June 2012
11/18/2011	\$12,221.00	Sagebrush Steppe		\$846,868.10	2011 Monitoring & Mgmt Costs & 2012 Projected Costs
12/13/2011	\$3,030.00	Sagebrush Steppe		\$843,838.10	Ecological baseline survey for Kackley Property
	\$59,992.44				
2011 Interest	Credit		\$33.00	\$843,871.10	
2012 Funding			\$368,348.47	\$1,212,219.57	
1/24/2012	\$80,000.00	Sagebrush Steppe		\$1,132,219.57	2010 Deep Creek Long Term Stew.

PacifiCorp
Bear River Implementation Projects
Land and Water Acquisition SA 3.1.5
315212

313212					
Posting Date	Invoice Amount (Debit)	Contract	Credit	Balance	Notes
6/29/2012	\$127,772.27	Sagebrush Steppe	Credit	\$1,004,447.30	2010 Mink Cr. Closing Cost
7/30/2012	\$25,000.00			\$979,447.30	2012 SSLT Staff Support
		Sagebrush Steppe		, ,	2010 Mink Cr. Fence Mobilization
8/13/2012	\$12,950.00	Sagebrush Steppe		\$966,497.30	2012 Kackley Nox. Weed
8/27/2012	\$645.00	Providia		\$965,852.30	2012 Kackley Nox. Weed
8/27/2012	\$973.14	Providia		\$964,879.16	2012 Kackley Nox. Weed
8/27/2012	\$3,355.00	Providia		\$961,524.16	,
9/5/2012	\$8,847.50	Sagebrush Steppe		\$952,676.66	2012 Mink Cr. Final Legal&Survey
10/3/2012	\$12,500.00	Sagebrush Steppe		\$940,176.66	2012 Eightmile Cr Ranch Appraisal
10/3/2012	\$8,000.00	Sagebrush Steppe		\$932,176.66	2012 Cottonwood Cr. Appraisal
10/24/2012	\$80,000.00	Sagebrush Steppe		\$852,176.66	2010 Mink Cr. Long Term Stew.
12/5/2012	\$12,500.00	Sagebrush Steppe		\$839,676.66	2012 Monitoring & Mgmt Cost
12/10/2012	\$11,839.71	Sagebrush Steppe		\$827,836.95	2010 Mink Cr Fence remaining
12/10/2012	\$602.50	Sagebrush Steppe		\$827,234.45	2012 Reimbursable Eightmile Cr Exp
12/10/2012	\$132.00	Sagebrush Steppe		\$827,102.45	2012 Reimbursable C'wood Exp
12/11/2012	\$3,264.00	Sagebrush Steppe		\$823,838.45	2012 Deep Cr Baseline
	\$388,381.12				
2012 Interest (	 Credit		\$0.00	\$823,838.45	To be calculated
2013 Funding			\$364,115.00	\$1,187,953.45	
Future 2013	\$25,000.00	Sagebrush Steppe		\$1,162,953.45	2010 Deep Cr. Site Plan Imp
Future 2013	\$251,000.00	Sagebrush Steppe		\$911,953.45	2012 Cottonwood acquisition
Future 2013	\$667,500.00	Sagebrush Steppe		\$244,453.45	2012 Eightmile acquisition

PacifiCorp
Bear River Implementation Projects
ECC Coordination Hours 2012

BRI-ECC (Labor Hours Only)\*

Name	Hours	Function		
Mark Stenberg	1085	Environmental Coordination		
Connely Baldwin	45	Environmental Coordination		
Beth Bendickson	3	Administrative Support		
Eve Davies	68	Environmental Coordination		
Diana De Tar	8	Administrative Support		
Kimberly McCune	25	Administrative Support		
Frank Shier	16	Environmental Coordination		
Miriam Hugentobler	458	Administrative Support		
Total	1708			

# Appendix A

ECC Members, Designated Alternates and Authorized Signatories

ECC Member and	Organization	Authorized Signatory
Designated Alternate		
Blaine Newman	Bureau of Land Management	Joe Kraayenbrink
Arn Berglund, Alternate		Idaho Falls District Manager
Marv Hoyt	Greater Yellowstone Coalition	Marv Hoyt
Andrea Santarsiere, Alternate		Idaho Director
Kevin Lewis	Idaho Rivers United	William Sedivy
Sara Eddie, Alternate		Executive Director
Dave Teuscher	Idaho Department of Fish and Game	Virgil Moore
Arnie Brimmer, Alternate		Director
Rick Just	Idaho Department of Parks and	Nancy Merrill
Kirk Rich, Alternate	Recreation	Director
Cary Myler	U.S. Fish and Wildlife Service	David Kampwerth
David Kampwerth, Alternate		Field Supervisor
Charlie Vincent	American Whitewater	Kevin Colburn
Kevin Colburn, Alternate		National Stewardship Director
Hunter Osborne	Shoshone-Bannock Tribes	Nathan Small
Yvette Tuell, Alternate		Chairman, Fort Hall Business Council
Lee Mabey (interim)	USDA-Forest Service	Harv Forsgren
Corey Lyman, Alternate		Regional Forester
Paul Burnett (outgoing rep)	Trout Unlimited	Kim Goodman-Trotter
Jim DeRito (incoming rep)		Director, Idaho Water Office
Warren Colyer, Alternate		
Lynn Van Every	Idaho Department of Environmental	Curt Fransen
Greg Mladenka, Alternate	Quality	Director
Susan Rosebrough	National Park Service	Christine Lehnertz
Dan Miller, Alternate		Regional Director
Mark Stenberg	PacifiCorp	Michael Dunn
Eve Davies, Alternate		President

# Appendix B

Grace-Cove Site Plan Compliance Monitoring and Performance Tracking

# **Grace-Cove Site Plan Compliance Monitoring**

# Sant Parcel Compliance Monitoring

Date: 8/30/2	012	Technician: Bryan Westerberg			
Issue		Corrective Action	Timeframe	Completed?	Comments
Public Access	•	Fence the parking area's east side and install a cattle gate or guard.	Fall 2005	YES	Initially completed
			Annual Inspection	YES	Fence in good working condition
	<ul> <li>Sign the Black Canyon Take-out and the parking area with: (1) a "Part 8" mounting sign; (2) 3 "Part 8" sign placards; (3) a Benefits of Hydro Power sign; (4) a Boating Caution and Warning sign; (5) a "Stop" sign;</li> </ul>	Spring 2006	YES	Completed	
		(6) a "Day Use Only" (7) a "No Fires" sign; (8) a "Speed Limit 10 mph" sign; (9) and, a "Pack It In, Pack It Out" sign according to the RTSP, Appendix C.	Monthly Inspections	YES	Good condition
	•	Maintain the parking area and maintain the roadway according to RTSP standards, p. 29.	Ongoing	YES	Good condition
	•	Ensure portable toilet is placed next to "Handicapped Parking" sign.	Annual Inspection	YES	Completed
	•	Maintain the portable toilet.	Biweekly	YES	Clean and in good working condition
	•	Remove debris and litter from the parking area and the gravel boat take-out area.	Weekly	YES	Good condition

## Sant Parcel Compliance Monitoring

Issue		Corrective Action	Timeframe	Completed?	Comments
		Destroy existing fire rings near the Black Canyon parking area and the boat take-out; rehabilitate these areas.	Fall 2005	YES	Initially completed
			Annual Inspection	YES	Fire activity continues to be a problem, future plans to install permanent fire area to help contain. Rehab efforts look good otherwise
	•	Maintain boat take-out area at Black Canyon recreation site (RTSP, p. 29).	Ongoing	YES	Initially completed
			Annual Inspection	YES	Good condition
	•	Complete the property boundary delineation on the east and south ends.	Fall 2005	YES	Completed
			Annual Inspection	YES	Boundaries delineated
	•	Ensure fence and fence post condition for all boundaries.	Annual Inspection	YES	Fence posts in good working condition
	•	Submit summary report of implementation of RTSP and FERC Form 80.	Summer 2011	YES	N/A
			6-year Intervals	YES	Initial form submitted in 2005
egetation lanagement	•	Revise the weed control contract to include backpack spraying and other appropriate techniques on areas away from roads and operating facilities. (Note: this action would affect all planning area parcels.).	Spring 2006/Revise as needed	YES	Ongoing

## **Sant Parcel Compliance Monitoring**

Issue		Corrective Action	Timeframe	Completed?	Comments
	•	Annual or biannual backpack spraying throughout the parcel only after other mechanical or biological control options have been evaluated.	Spring 2006	YES	Initially completed
			Semiannual Rx/Monitoring	YES	Noxious weed control preformed and area shows improvement over past season.
Wetland and Riparian Habitat	•	Fence the riparian system, extending the west parking area boundary along the river (Figure 2.).	Spring 2006	YES	Completed
Management			Annual Inspection	YES	No trespass activity
Agricultural Uses	•	Update the grazing lease agreement.	Fall 2006	YES	Completed
			Update as needed	YES	Ongoing
	•	Conduct annual pre-grazing forage height assessment.	Spring 2006	YES	Completed

## **Sant Parcel Compliance Monitoring**

Date: 8/30/20	reclinician. Bryan westerberg					
lssue		Corrective Action	Timeframe	Completed?	Comments	
			Annual Inspection	YES	Completed	
	•	Train lessees on forage utilization monitoring.	Fall 2006	YES	Completed in April of 2007	
	•	The lessee must submit forage utilization monitoring reports as required by the lease agreement.	Fall 2006	YES	Completed spring 2007	
			Monthly	YES	Ongoing	
	•	Reconstruct north/south interior fence to allow a two-pasture grazing system within the parcel.	Fall 2005	YES	Completed	
	•	Ensure interior fence and fence post condition.	Annual Inspection	YES	Fence in good working condition	

## **Mansfield Parcel Compliance Monitoring**

		, ,			
lssue		Corrective Action	Timeframe	Completed?	Comments
Public Access	•	Post the west boundary with property delineation markers.	Summer 2005	YES	Completed
	•	Determine whether north and south boundary fences are complete and accurately placed, and address any discrepancies noted.  Ensure fence and fence post condition on all boundaries.	Annual Inspection	YES	Completed—Good condition
	•	Maintain existing pedestrian bridge.  Secure the southern access gate to prohibit future vehicle travel without PacifiCorp approval. If maintenance is required on the conveyance pipe, written notice will be required of the owners	Fall 2005	YES	Completed
		describing the type of work prior to access being permitted.	Annual Inspection	YES	Soft gate at entrance is shut-Area in good condition
Vegetation Management	•	Rehabilitate the water conveyance line by completing the following measures:	Fall 2005/Spring 2006	YES	Good condition
		<ol> <li>Remove discarded, steel pipeline segments and other debris from the parcel.</li> <li>Repair the side cuts and drainage pathways along the 12-inch pipeline corridor. Feather or taper the edges and cover with available topsoil. During the repair process, place topsoil on the surface to enhance revegetation efforts.</li> </ol>	Annual Inspection	YES	Area looks good, lots of continued growth. Pile of steel pipe still remains at south entrance by steel gate, plans are for KCA construction to remove

## **Mansfield Parcel Compliance Monitoring**

Issue	Corrective Action	Timeframe	Completed?	Comments
	3. Revegetate the entire area with native vegetation (weed free, native seed mixture) to reduce the vision impact of a linear feature.			
	Spot treat weed species along the pipeline corrido with herbicide to control weeds. Care should be taken to avoid spraying new broadleaf or shrubby	Spring 2005	YES	
	vegetation intended for the corridor.	Semiannual or Annual Rx/Monitoring	YES	Weed control was done in 2012, conditions have improved since from 2011—efforts ongoing
	Biannual backpack herbicide applications will be necessary to control weeds throughout the parcel and to encourage complete site recovery.	Spring 2006	YES	
		Semiannual or Annual Rx/Monitoring	YES	Weed control was done in 2012, conditions have improved since from 2011—efforts ongoing
	Intensive backpack spraying weed control along 0. stretch of river integrated with mechanical and biological control measures.	Spring 2006	YES	Completed
		Semiannual or Annual Rx/Monitoring	YES	Weed control was done in 2012, conditions have improved since from 2011—efforts ongoing
Wetland and Riparian Habitat Management	Investigate piped diversion to determine if spr flow could be returned to Bear River.	Spring 2005	YES	Note: Determined to be infeasible to return flow to river.

Mansfield Parcel Compliance Monitoring Date: 8/30/2012 Technician: Bryan Westerberg					
Issue	Corrective Action	Timeframe	Completed?	Comments	
Agricultural Uses	Not Applicable.				

Penstock Parcel Compliance Monitoring Date: 8/30/2012 Technician: Bryan Westerberg					
Issue		Corrective Action	Timeframe	Completed?	Comments
Public Access	•	Confirm boundary alignment and post the west boundary with ownership signs.	Fall 2005	YES	Completed
			Annual Inspection	YES	Good condition
	•	Ensure fence and fence post condition on all boundaries	Annual Inspection	YES	Good condition
Vegetation	•	Spray herbicides along the penstock access roads to manage weeds.	Spring 2005	YES	Completed
Management			Semiannual or Annual Rx/Monitoring	YES	Weed control conducted, improving—efforts ongoing
	•	Construct water bars every 200 feet on the access roads made from soil with a 2 to 8 degree out slope	Fall 2005	YES	Runoff ditch created along penstock and access roads Will be annually monitored.
		to divert water flow.	Annual Inspection	YES	Working well

#### **Penstock Parcel Compliance Monitoring** Date: 8/30/2012 **Technician: Bryan Westerberg** Timeframe Completed? **Corrective Action** Comments Issue Utilize short duration (10 days) grazing as an YES Occasionally grazed; depends on lessee Ongoing additional control for weedy annual grasses. Semiannual or Annual YES Rx/Monitoring Ensure spring boxes and the downstream wetlands Completed Fall 2006 YES are protected. Wetland and **Riparian Habitat** Annual Management YES Protected, some fence repair needed Inspection Include the parcel in the grazing lease agreement for Spring 2006 YES Initially completed the Sant and Dugway parcels. **Agricultural Uses** Update as YES Need to update with Property needed Conduct annual pre-grazing forage height YES Annual assessment. Completed Inspection Train lessee on forage utilization monitoring. Spring 2006 YES Completed in April 2007 The lessee must submit forage utilization monitoring Spring 2006 YES Initially completed reports as required by the lease agreement.

Monthly

YES

Sent to Property

#### **Cove Forebay West Parcel Compliance Monitoring** Date: 8/30/2012 **Technician: Bryan Westerberg** Timeframe Completed? **Corrective Action** Comments Issue Complete the property delineation and boundary Summer 2005 YES Completed fence and post indicating ownership. **Public Access** Annual YES Good condition Inspection Ensure fence and fence post condition on all Annual boundaries. YES Good condition Inspection Undertake appropriate weed control measures along Spring 2006 YES the riparian area and in localized, internal areas. Vegetation Semiannual or Management Weed control was done in 2012, conditions have improved YES Annual since from 2011—efforts ongoing Rx/Monitoring Revise the monitoring plan for weeds and Decommissioning not completed until winter 2006 revegetation efforts following Cove Fall 2006 YES Added new performance tracking photo pt. in 2012 decommissioning activities. Revise the monitoring plan for wetland and riparian areas following Cove decommissioning activities. Wetland and Decommissioning not completed until winter 2006 Fall 2006 YES **Riparian Habitat** Added new performance tracking photo pt. in 2012 Management Not Applicable. **Agricultural Uses**

#### **Dugway Parcel Compliance Monitoring** Date: 8/30/2012 **Technician: Bryan Westerberg** Completed? **Corrective Action** Timeframe Comments Issue Fence pasture throughout. Spring 2006 YES Completed **Public Access** Ensure fence and fence post condition. Annual YES Good condition inspection. Control localized weed infestations with herbicide YES Spring 2006 applications and other appropriate techniques. Vegetation Semiannual or Management Weed control was done in 2012, conditions have improved Annual YES since from 2011—efforts ongoing Rx/Monitoring Fence the channel currently used as the cattle water Fall 2006 YES Not completed until spring 2007 source and develop a water trough in the northeast Wetland and corner of the parcel. **Riparian Habitat** Annual YES Good condition Management inspection Include the parcel in the grazing lease agreement YES Completed spring 2007 Fall 2006 that includes the Sant and Penstock parcels. **Agricultural Uses** Update as YES Completed needed Conduct annual pre-grazing forage height Annual YES Completed assessment. inspection. Train lessee on forage utilization monitoring. Fall 2006 YES Completed The lessee must submit forage utilization monitoring YES Initially completed Fall 2006 reports as required by the lease agreement. Monthly YES Completed 2011

#### **Kackley Springs Parcel Compliance Monitoring** Date: 8/30/2012 **Technician: Bryan Westerberg Corrective Action** Timeframe Completed? Comments Issue Confirm that the boundary delineation and fencing Fall 2005 YES are complete and accurate. **Public Access** Annual YES Inspection Ensure fence and fence post condition on all Annual YES boundaries. Inspection Maintain the existing road. Ongoing YES Annual YES Good working condition Inspection Undertake appropriate weed control measures Ongoing YES throughout the parcel Vegetation Semiannual or Management Weed control was done in 2012, conditions have improved Annual YES since from 2011—efforts ongoing Rx/Monitoring Develop and implement a plan to either re-divert

2009

YES

Plan and construction initially complete; ongoing work to

improve habitat for BCT.

Kackley Springs flows or otherwise maintain them in

a configuration favorable to aquatic resources.

Wetland and

Management

**Riparian Habitat** 

**Agricultural Uses** 

Not Applicable.

#### **Cove Plant Parcel Compliance Monitoring**

Date: 8/30/2012 Technician: Bryan Westerberg

Date: 8/30/2012		reclinician. Bryan westerberg			
lssue		Corrective Action	Timeframe	Completed?	Comments
	•	Complete the property delineation.	Summer 2005	YES	Completed
Public Access			Annual Inspection	YES	Good condition
	•	Ensure fence and fence post condition.	Annual Inspection	YES	Good working condition
	•	Maintain the existing road.	Ongoing	YES	
			Annual Inspection	YES	Good working condition Weed control, Russian thistle
Manatatian	•	Undertake appropriate weed control measures throughout the parcel, including specifically the rock	Ongoing	YES	Initially completed
Vegetation Management		spoil piles on river bank.	Semiannual or Annual Rx/Monitoring	YES	Weed control was done in 2012, conditions have improved since from 2011—efforts ongoing
	•	Complete Cove buffer fence project.	Fall 2006	YES	Completed
	•	Ensure Cove buffer fence condition.	Annual Inspection	YES	Good working condition
Wetland and	•	Implement Cove buffer fencing to protect riparian area from grazing impacts.	Fall 2005	YES	Completed
Riparian Habitat Management			Annual Inspection	YES	Good condition-repairs complete
	•	Update the parcel's grazing lease agreement.	Fall 2006	YES	No grazing in 2012
Agricultural Uses			Update as needed	YES	

#### **Cove Plant Parcel Compliance Monitoring** Date: 8/30/2012 **Technician: Bryan Westerberg** Completed? **Corrective Action** Timeframe Comments Issue Conduct annual pre-grazing forage height Fall 2006 YES No grazing in 2012 assessment. Train lessees on forage utilization monitoring. Annual N/A Completed in April 2007 Inspection The lessee must submit forage utilization monitoring Fall 2006 N/A No grazing 2012 reports as required by the lease agreement. N/A Monthly No grazing 2012

# **Grace-Cove Performance Tracking**

	Sant Parcel Performance Tracking  Date: 9-6-12 Technician: Bryan Westerberg Initial Performance Tracking:  X Check if DFCs have been reviewed.							
Issue	Desired Future Condition	Performance Tracking	GPS/ Photo Pt.	YES/NO	Comments			
Public Access	PA1 - Viable recreational uses are maintained and/or improved. (also PA2, PA5, PA6, PA7, VM1, WR1, WR2, and AU3.)	Are desired recreation activities occurring without discernible adverse environmental impacts?  • Are recreation opportunities, rules, and boating and fishing access at the Black Canyon take-out evident?  • Is public signage easily visible and appropriately located?  • Are adverse conditions occurring outside the recreation area?	SP1	YES	Area looks good, lots of use—Plans are to add interpretative signs			
	PA2 - Disturbed lands are improved to restore healthy vegetated communities. (also VM1, WR1, and WR3.)	Is there noticeable improvement in riparian habitat since fire ring rehabilitation and sign placement?  • Is there any new fire activity in the vicinity of the Black Canyon take-out?  • Is trampled vegetation in the area recovering?	SP2	YES	Riparian area looks good, continued improvement, new fire ring activity still a problem—plans are to add permenant fire pit area to deal this issue			

Sant Parcel Performance Tracking Date: 9-6-12 Technician: Bryan Westerberg Initial Performance Tracking:  X Check if DFCs have							
Issue	Desired Future Condition	Performance Tracking	GPS/ Photo Pt.	YES/NO	Comments		
Wetland and Riparian Habitat	WR2 - Riparian zones, wetlands and aquatic resources are healthy and are functioning properly. (also PA2, PA7, VM1, VM2, WR1, AU3, and AU4.)	Since implementation of the Site Plan, is the wet meadow habitat stable or increasing?  • Is there evidence of livestock use (e.g. manure, trampling, or trails)?  • Are riparian species, especially shrub and woody species, increasing?	SP3 SP4	YES	Wet meadow looks good No livestock use present Species are stable		

Mansfield Parce	Mansfield Parcel Performance Tracking						
Date: 9-6-2012	Technician: Bryan Westerberg Init	Ľ	Check if DFCs have been reviewed.				
Issue	Desired Future Condition	Performance Tracking	GPS/ Photo Pt.	YES/NO	Comments		
Vegetation Management	VM2 - The extent of undesirable or weedy vegetation is reduced and treatments are scheduled as necessary. (also PA2, PA7, VM2, VM3, and WR2.)	Are weeds and other undesirable species decreasing?	MP1	YES	Weed control was done in 2012, conditions have improved since from 2011—efforts ongoing		
Wetland and Riparian Habitat Management	WR2 - Riparian zones, wetlands, and aquatic resources are healthy and are properly functioning. (also PA2 and VM1.)	Are riparian species, especially shrub and woody species, increasing around the footbridge?	MP2	NO	Grazed very heavily		

Penstock Parcel Performance Tracking  Date: 9-6-12 Technician: Bryan Westerberg		Initial Performance Tracking: September 2009		X Check if DFCs have been reviewed.	
Issue	Desired Future Condition	Performance Tracking	GPS/ Photo Pt.	YES/NO	Comments
Wetland and Riparian Habitat Management	WR1 - Wetland and riparian resources, spring complexes and the river shoreline are buffered and protected. (also PA2, PA7, VM1, VM2, AU3, and AU4.)	Are the wetland/spring box areas healthy and properly functioning?  • Is there evidence of livestock use (e.g. manure, trampling, or trails)?	No PP	YES	Fence on the north side of spring box area needs repair and clearing (not PacifiCorp fence)—no new grazing present in 2012 .

Kackley Springs Parcel Performance Tracking Date: 9-6-2012 Technician: Bryan Westerberg		Initial Performance Tracking: September 20	009	X Check if DFCs have been reviewed.		
Issue	Desired Future Condition	Performance Tracking	GPS/ Photo Pt.	YES/NO	Comments	
Vegetation Management	VM2 - The extent of undesirable or weedy vegetation is reduced and treatments are scheduled as necessary.	Are weeds and other undesirable species decreasing?	KSP1	YES	Looks good	

	el Performance Tracking			Γ,		
Date: 9-6-12	Technician: Bryan Westerberg	Initial Performance Tracking: September 2009	)		Check if DFCs have been reviewed.	
Issue	Desired Future Condition	Performance Tracking	GPS/ Photo Pt.	YES/NO	Comments	
Wetland and	WR1 - Wetland and riparian resources, spring complexes and the river shoreline are buffered and protected. (also PA7, VM1, AU3,	Since implementation of the Site Plan, are shrub/woody species increasing?	CPP1	YES	Sites look good, weed populations down	
Habitat Management	and AU4.)		CPP2	YES	from last year, grass cover very good— willow growth excellent especially CPP1	

# **Grace Performance Tracking Photos September 2012**

Sant Parcel



SP1

Sant Parcel



SP2

# **Sant Parcel**



SP3

# **Sant Parcel**



SP 4

# **Mansfield Parcel**



MP1

# **Mansfield Parcel**



MP2

# **Kackley Springs Parcel**




KSP1

# **Cove Plant Parcel**



CPP1

### **Cove Plant Parcel**



CPP2



Cove Forebay (New Photo Point added in 2012)

# Appendix C

Cove Shoreline Buffer Fence Annual Monitoring Report

### **Cove Shoreline 2012 Buffer Fence Annual Monitoring Report**

In the fall of 2006 a fence line was constructed on the west side of the Bear River, essentially running the length of the Grace-Cove project area, as part of the required implementation of the 2003 Federal Energy Regulatory Commission (FERC) Bear River Idaho license (FERC No. 20). The fence line was constructed on private land not owned by PacifiCorp, between the former Cove Forebay and the Cove plant to fulfill the requirements of the Bear River License Article 426. The new fence line was constructed to create a buffer zone to protect the river and its banks from livestock grazing and any other agricultural land uses. This project involved PacifiCorp Energy, the United States Fish and Wildlife Service (USFWS), and several private land owners whose property abutted the Bear River. New fence construction, as well as the updating of existing fence lines, resulted in approximately 9,000 feet of continuous fence line along the Bear River. This fence line provides protection from livestock grazing and other agricultural uses. Currently 1.5 miles of riparian zone along both sides of the Bear River between the Grace Hydro Plant and the former Cove Plant is now protected by this fence line (fulfilling in part, License Articles 425 and 426). This protection will help to improve the overall condition of the riparian zone as well as improve bank stabilization, wildlife habitat and water quality.

Since completion of the fence line in 2006, Sagebrush Steppe Land Trust (SSLT), in conjunction with the Environmental Coordination Committee (ECC), has purchased 154 acres of land on the east side of the Bear River that is adjacent to the Cove shoreline buffer. To further protect this stretch of the river, SSLT created perpetual conservation easements with the private landowners within the area between the fence and the river for additional protection from future undesired uses.

PacifiCorp is responsible for annual fence monitoring and inspection, as well as any required maintenance for the duration of the FERC license, which will expire in 2033. SSLT will be responsible for all other required land management practices within this buffer.

Annual monitoring was conducted in the spring of 2012 and the fence was found to be in overall good condition. There has been some confusion in several previous years as to the photo point location at McCurdy I. In past years the photo has been taken along the old riparian fence looking south. In 2010 a new photo point was established at the corner of the new fence looking south along the west boundary below the channel. During the 2011 monitoring, the photo was taken at the former riparian fence location. In 2012 the correct photo point location was reestablished and the old riparian fence is scheduled to be removed in the fall of 2012 to eliminate confusion and potential obstruction of wildlife use. The McCurdy II sections of the buffer fence are in need of repairs and maintenance is scheduled for fall 2012 as well. In 2010 the Harris section of fence was divided into two separate sections, the Harris BLM and Harris riparian sections. A photo point was established on the BLM section along the property line looking west, while the photo point for the riparian section remained the original photo point which is located on the south end of the Harris section looking north up-river along the narrow riparian area. During the 2011 monitoring the BLM section Harris photo point was missed. In 2012 both photo points were reestablished and monitored separately. Notes and photos from each individual fence segment from the 2012 monitoring are included below.

Olsen I: Length: 440 feet

**Type:** 4-strand, barbwire on steel posts.

**Baseline Condition:** Fence moved (December 2007) to correct property boundary. Fence line runs east and west through riparian zone. Fence line is in good condition. Riparian area is dominated by sedges and wet meadow grasses, and is in good condition.

**2012 Maintenance required**: No maintenance required at time of inspection.

2012 Easement conflict: None

#### 2012 photo taken looking west from fence corner.



Olsen I 2012

McCurdy I: Length: 320 feet

**Type:** Existing and upgraded, 6-strand, barbwire on steel and wood posts.

**Baseline Condition:** There has been some confusion of the location of the McCurdy fence segment. The actual location is west of Olsen I on the hillside below the canal. The fence line borders the SSLT property on the west boundary. The photo point used in previous years was looking south through the McCurdy I riparian along the old fence line. In 2010 a new photo point was established for McCurdy I, looking south from the fence corner below the canal.

**2012 Maintenance required**: None, fence in good working condition. The old riparian fence is scheduled to be removed in fall of 2012.

2012 Easement conflict: None

#### 2012 photo looking south on west boundary.



McCurdy I 2012

Hansen: Length: 200 feet

**Type:** 5-strand, barbwire on steel posts.

**Baseline Condition:** Fence line is in good condition, as well as the riparian area. Riparian area is dominated by small stands of willows along with cattails and other emergent marsh-type grasses.

2012 Maintenance required: Wreck out existing, old interior fences that are no longer needed,

scheduled for fall 2012.

2012 Easement conflict: None

#### 2012 photo looking south through Hansen riparian.



Hansen 2012

McCurdy II: Length: 900 feet

**Type:** Field fence, 1-strand barb wire below, 2-strand barb wire above, steel posts.

**Baseline Condition:** Fence line and riparian zone are in good condition. Riparian zone dominated by dense stands of woody shrubs, including Wood's rose and black hawthorn. In 2012 some trespass grazing occurred due to fence damage.

**2012 Maintenance required:** The fence is in need of repair, see photos below. The fence is tipping over and needs to be tightened.

**2012 Easement conflict:** Some trespass grazing, cow trails.

#### 2012 photo looking south through McCurdy II riparian zone.



2012 McCurdy II



McCurdy II fence damage 2012



McCurdy II fence damage 2012

Olsen II: Length: 2700 feet

Type: Combination of existing, upgraded 7-strand barb wire on steel and wood posts and new 5-strand

barb wire on steel posts.

Baseline Condition: Fence line and riparian area in overall good condition. Riparian area dominated

by grasses and willow and other shrub stands.

2012 Maintenance required: None

2012 Easement conflict: None.

#### 2012 photo looking south through riparian zone.



2012 Olsen II

Harris: Length: 4440 feet

**Type**: Combination of new, 5-strand barb wire on steel posts and new field fence with 2-strand barb wire on top, on steel posts, two soft gates included to provide access to lessees on embedded 40-acre BLM lease.

**Baseline Condition:** The Harris section of fence line is currently monitored in two parts, Harris Riparian and Harris BLM sections. In previous years the two sections were monitored as one segment, but starting in 2010 they have been monitored as two separate sections. The Harris BLM section fence line separates the Harris property from BLM property; a new photo point for this section was established in 2010. This area is dominated by grasses and shrubs and was found in good condition in 2010. The riparian area is a very narrow strip along the Bear River with steep banks. The area is dominated by grasses and small stands of willows.

#### **Harris BLM Section:**

2012 Maintenance required: None. Notify BLM of Phragmites on both sides of river.

2012 Easement conflict: None

#### 2012 photo taken looking west along BLM property line.



2012 Harris BLM Section

**Harris Riparian Section:** 

2012 Maintenance required: None.

2012 Easement conflict: None

2012 photo taken looking north along riparian/upland area.



2012 Harris Riparian Section

# Appendix D

Oneida Site Plan Compliance Monitoring and Performance Tracking

# **Oneida Compliance Monitoring**

Cottonwood Creek Parcel Compliance Monitoring
Date: August 20, 2012 Technician: Bryan Westerberg

Date: August 20, 20	12 Technician: Bryan Westerberg			
Issue	Corrective Action	Timeframe	Completed?	Comments
Dalilla Assass	<ul> <li>Complete the property boundary on the above- water portions of the parcel.</li> </ul>	Spring 2007	YES	Completed September 2009
Public Access	water portions of the parcel.	Annual inspection.	YES	
	<ul> <li>Insure fence and fence post condition on all boundaries.</li> </ul>	Spring 2007	YES	Initially completed
	boundaries.	Annual inspection.	YES	Fence good working condition, Inspection completed spring of 2012
Vegetation	Revise the weed control contract to include backpack spraying and other appropriate techniques	Fall 2006	YES	Initially completed
Management	on the above-water portions of the parcel. (Note: this action would affect all parcels.)	Revise as needed; monitor seasonally.	YES	Vegetation looks good, weeds decreasing
Wetland and	As long as the riparian zone and wetland areas above the waterline are protected, no other action is	Spring 2008	YES	Initially completed September 2009
Riparian Habitat Management	required.	Annual inspection.	YES	Ongoing
Agricultural Uses	Not Applicable.			

#### **Oneida Plant Parcel Compliance Monitoring**

Date: August 20, 2	012	Technician: Bryan Westerberg			
Issue		Corrective Action	Timeframe	Completed?	Comments
Public Access	•	Use appropriate methods to determine and demarcate PacifiCorp-owned lands.	Fall 2007	YES	Initially completed summer 2007
			Annual inspection.	YES	Looks good
		<ul> <li>Insure fence and fence post condition on all boundaries.</li> <li>Complete the signage and facilities at the Day Use Area and the Oneida Narrows put-in with: (1) recreational rules signs; (2) "Part 8" signs; (3) a</li> </ul>	Spring 2008	YES	Initially completed spring 2011
		"Stop" sign; (4) "No Fires" signs; (5) "Speed Limit 10 mph" signs; (6) "Pack It In, Pack It Out" signs; (7) a portable toilet at the put-in; and (8) a replacement for the composting toilet at the Day Use Area.  Post "No Trespassing" and ownership signs on the west side near the pedestrian bridge and "lawn area" to prevent public access to the bypassed reach and "old camp' areas.	Annual inspection.	YES	Fences good for the most part, several large trees down across fence below camp. Need brush removal as well just above camp. Signs look good. Need to replace water flow gauge and interpretive sign at boater put in, they are missing, scheduled 2013
	•	Maintain the parking areas according to RTSP standards (p. 29).	Ongoing	YES	Initially completed
			Annual inspection/ Biweekly removal of debris.	YES	Looks good, lots of public use
	•	Maintain boat access at Oneida Narrows put-in and the Day Use Area (RTSP, p. 29).	Ongoing	YES	Initially completed

#### **Oneida Plant Parcel Compliance Monitoring**

Date: August 20, 20	UIZ	Technician: Bryan Westerberg		T	
lssue		Corrective Action	Timeframe	Completed?	Comments
			Monthly (in season) inspection of boat launches for debris/ Biannually (preand post-season) inspection of boat launch and removal of debris.	YES	Both boat launches look good
	•	Coordinate with the BLM to control public access to the bypassed reach.	Fall 2006	YES	Initially completed fall 2006
Vegetation	•	the riparian zone and the Oneida Project Road as well	Spring 2007	YES	Initially completed
Management		as in localized, internal areas.	Also see the Performance Tracking form.	YES	Weeds generally controlled
Wetland and	•	As long as the riparian zone and wetland areas are protected, no other action is required.	Spring 2008	YES	Initially completed
Riparian Habitat Management			Annual inspection.	YES	Good
Agricultural Uses	No	ot Applicable.			

#### Westside Parcel Compliance Monitoring

Issue	Corrective Action	Timeframe	Completed?	Comments		
	Use appropriate methods to determine and	Fall 2007	YES	Initially completed summer 2007		
Public Access	demarcate PacifiCorp owned lands.	Annual inspection.	YES	Annual inspection complete spring 2012		
	Insure fence and fence post condition on all	Spring 2008	YES	Initially completed		
	boundaries to prevent trespass grazing and OHV access.	Annual inspection.	YES	Fence inspection completed spring of 2012 and fence in overall good condition. Some areas need brush and tree removal along fence line		
	Revegetate the lowlands with native upland	Fall 2011	YES	Initially completed fall 2010		
Vegetation Management	vegetation if agricultural use is discontinued.	Annual inspection.	YES	2012 - Looks good		
	Undertake appropriate weed control measures along the riparian zone and in localized, internal areas.	Spring 2007	YES	Initially completed		
		See Performance Tracking form.	YES	Weeds generally controlled		
Wetland and	<ul> <li>As long as the riparian zone and wetland areas are protected, no other action is required.</li> </ul>	Spring 2008	YES	Initially completed		
Riparian Habitat Management		Annual inspection.	YES	Good condition		
Agricultural Uses	Establish an agricultural use or alternative reclamation plan for the parcel.	Spring 2011	YES	Land reclaimed and converted to "conservation upland" status fall of 2010 and remains in 2012		
	Implement the following measures, if applicable:					
	Conduct annual pre-grazing forage height assessment:	Spring 2007 (or prior to initiating grazing)	N/A	N/A		
		Annual inspection.	N/A	N/A		

# **Westside Parcel Compliance Monitoring** Date: August 20, 2012 **Technician: Bryan Westerberg**

Date. August 20, 20		reclificall. Dryall Westerberg			
Issue		Corrective Action	Timeframe	Completed?	Comments
	•	Train lessee on forage utilization monitoring.	Spring 2007 (or prior to initiating grazing)	N/A	N/A
			As needed.	N/A	
	•	Obtain lessee forage utilization monitoring reports as required by the lease agreement.	Monthly	N/A	N/A
			See the Performance Tracking form.	N/A	
	•	Complete interior and riparian zone fences to allow a multi-pasture grazing system within the parcel.	Spring 2007 (or prior to initiating grazing)	N/A	N/A
			Annual inspection.	N/A	
	•	Develop and inspect water sources at appropriate locations or water trucking plan.	Spring 2007 (or prior to initiating grazing)	N/A	N/A
			Annual inspection.	N/A	N/A

#### **Eastside Parcel Compliance Monitoring**

Date: August 20,	2012	Technician: Bryan Westerberg	T		
Issue		Corrective Action	Timeframe	Completed?	Comments
Public Access		Use appropriate methods to determine and demarcate PacifiCorp owned lands.	Fall 2007	YES	Completed
			Annual inspection.	YES	Some carsonite markers replaced
		Insure fence and fence post condition on all boundaries to prevent trespass grazing and OHV access.	Spring 2008	YES	Initially completed
	6		Annual inspection.	YES	Fence inspected spring of 2012 and in good condition
	• (	Close dispersed campsites using rocks or fences.	Spring 2007	YES	Completed
			Annual inspection	YES	Campsites remain closed - 2012
	Remove existing fire rings at undesignated	Remove existing fire rings at undesignated	Spring 2007	YES	Completed
	(	campsites.	Annual inspection	YES	Looks good
	• 1	Rehabilitate dispersed campsites, where necessary.	Spring 2007	YES	Completed
Vegetation Management			Annual inspection.	YES	Good condition
		Revegetate the pastures with native upland vegetation if agricultural use is discontinued.	Fall 2011	YES	Ag used discontinued Initially completed fall 2010
			Annual inspection.	YES	Looks good-native vegetation increasing
		Undertake appropriate weed control measures along the riparian zone and in localized, internal areas.	Spring 2007	YES	Initially completed
			Biannual Rx/Monitoring	YES	Weeds generally controlled.

#### **Eastside Parcel Compliance Monitoring** Date: August 20, 2012 **Technician: Bryan Westerberg Corrective Action Timeframe** Issue Completed? Comments As long as the riparian zone and wetland areas are Spring 2008 YES Initially completed protected, no other action is required. Wetland and **Riparian Habitat** Annual Management Remains protected YES inspection. Establish an agricultural use or alternative No agricultural use reclamation plan for the parcel. **Agricultural Uses** Land reclaimed and converted to Spring 2011 YES "conservation upland" status Implement the following measures, if applicable: Conduct annual pre-grazing forage height Spring 2007 assessment: (or prior to N/A initiating Grazing not taking place grazing) N/A Annual N/A inspection Spring 2007 Train lessee on forage utilization monitoring. (or prior to N/A initiating N/A grazing) N/A As needed. Obtain lessee forage utilization monitoring reports Monthly N/A N/A as required by the lease agreement. See the Performance N/A N/A

Tracking form.

Eastside Parcel C	Eastside Parcel Compliance Monitoring						
Date: August 20,	, 2012	Technician: Bryan Westerberg					
Issue		Corrective Action	Timeframe	Completed?	Comments		
	•	Complete interior and riparian zone fences to allow a multi-pasture grazing system within the parcel.	Spring 2007 (or prior to initiating grazing)	N/A	Grazing not taking place N/A		
			Annual inspection.	N/A	N/A		
	•	Develop and inspect water sources at appropriate locations or water trucking plan.	Spring 2007 (or prior to initiating grazing)	N/A	N/A		
			Annual inspection.	N/A	N/A		

Redpoint Parcel Compliance Monitoring					
Date: August 20, 2	2012	Technician: Bryan Westerberg	1	ı	
Issue		Corrective Action	Timeframe	Completed?	Comments
Public Access	•	Use appropriate methods to determine and demarcate PacifiCorp owned lands.	Fall 2007	YES	Initially completed
			Annual inspection.	YES	
	•	Insure fence and fence post condition on all boundaries to prevent trespass grazing and OHV access.	Spring 2008	YES	Initially completed
			Annual inspection.	YES	Fence inspection spring of 2012-in good condition
	•	Close dispersed campsites using rocks or fences.	Spring 2007	YES	Initially completed

#### **Redpoint Parcel Compliance Monitoring**

Issue	Corrective Action	Timeframe	Completed?	Comments
		Annual inspection.	YES	No new camping-looks good
	Remove existing fire rings at undesignated campsites.	Spring 2007	YES	Initially completed
	Companies.	Annual inspection.	YES	No new fire rings
Vegetation	Rehabilitate dispersed campsites where necessary.	Spring 2007	YES	Initially completed
Management		Annual inspection.	YES	Site/vegetation recovery proceeding
	<ul> <li>Revegetate with native upland vegetation if agricultural use is discontinued.</li> </ul>	Fall 2011	YES	Ag use discontinued – Initially completed fall 2010
	agreatural ase is assessmented.	Annual inspection.	YES	Native vegetation increasing, looks good
	Undertake appropriate weed control measures along the riparian zone and in localized, internal areas.	Spring 2007	YES	Initially completed
		Also see the Performance Tracking form.	YES	Weeds generally controlled
Wetland and	As long as the riparian zone and wetland areas are protected, no other action is required.	Spring 2008	YES	Initially completed 2009
Riparian Habitat Management		Annual inspection.	YES	Looks good-lots of growth
	Establish an agricultural use or alternative reclamation plan for the parcel.	Spring 2011	YES	No ag use – reclamation plan initially completed in 2010

#### **Redpoint Parcel Compliance Monitoring**

Issue	Corrective Action	Timeframe	Completed?	Comments
•	Conduct annual pre-grazing forage height assessment:	Spring 2007 (or prior to initiating grazing)	N/A	Grazing not taking place N/A
		Annual inspection.	N/A	,
	Train lessee on forage utilization monitoring.	Spring 2007 (or prior to initiating grazing)	N/A	Grazing not taking place N/A
		As needed.	N/A	N/A
	Obtain lessee forage utilization monitoring reports as required by the lease agreement.	Monthly	N/A	N/A
		See the Performance Tracking form.	N/A	
	<ul> <li>Complete interior and riparian zone fences to allow a multi-pasture grazing system within the parcel (for grazing or cultivation practices).</li> </ul>	Spring 2007	N/A	N/A
	grazing or cultivation practices).	Annual inspection.	N/A	N/A
	Develop and inspect water at appropriate locations or water trucking plan.	Spring 2007	N/A	N/A
		Annual inspection.	N/A	N/A

#### Mink Creek Parcel Compliance Monitoring

Date: August 21,	2012 Technician: Bryan Westerberg			
Issue	Corrective Action	Timeframe	Completed?	Comments
Public Access	Use appropriate methods to determine and demarcate PacifiCorp owned lands.	Fall 2007	YES	Completed summer 2007
		Annual inspection	YES	Some carsonites were replaced with t-posts in areas where too rocky and carsonite markers continued to fall over
	Insure fence and fence post condition on all boundaries to prevent trespass grazing and OHV	Spring 2008	YES	
	<ul> <li>Extend northern fence line further into the river to prevent trespass grazing.</li> <li>Complete the signage and facilities at the Oneida Narrows take-out with: (1) a recreational rules sign; (2) a "Part 8" sign; (3) a "No Fires" sign; (4) a "Pack It In, Pack It Out" sign; and (5) a portable toilet.</li> </ul>	Annual inspection.	YES	Fence inspection in spring of 2012-good condition. Signs in good condition
	Install one sign at the planning area's south entrance that includes: (1) recreational rules; (2) "Part 8"; (3) "No Fires"; (4) a "Speed Limit 10 mph"; and, (5) "Pack It In, Pack It Out" requirement.	NO	Checked site plan in 2010, sign at south entrance not required, there is a part 8 sign at take out that has all rules and regulations-No ATV sign to be added to entrance of canyon	
		Annual inspection.	YES	Consider plan update?/Unchanged in 2012
	Maintain the Narrows take-out parking area according to RTSP standards (p. 29).	Ongoing	YES	Initially completed
		Annual inspection/ Biweekly removal of debris.	YES	Parking area in good condition

#### Mink Creek Parcel Compliance Monitoring

Issue	Corrective Action	Timeframe	Completed?	Comments
	Maintain boat access (RTSP, p. 29).	Ongoing	YES	Initially completed
		Annual inspection.	YES	Boat access in good condition, lots of public use
	Close dispersed campsites.	Spring 2007	YES	Initially completed
		Annual inspection.	YES	Campsites still closed, no activity
	Remove existing fire rings at undesignated campsites.	Spring 2007	YES	Initially completed
		Annual inspection.	YES	No new fire rings
	Rehabilitate dispersed campsites where necessary.	Spring 2007	YES	Initially completed 2008
		Biannual or Annual Rx/Monitoring	YES	Looks good – no change
	Undertake appropriate weed control measures along the riparian zone and in localized, internal areas.	Spring 2007	YES	Initially completed
		Biannual or Annual Rx/Monitoring	YES	Weeds generally controlled
Vetland and	As long as the riparian zone and wetland areas are protected, no other action is required.	Spring 2008	YES	Initially completed
iparian Habitat Ianagement		Annual inspection	YES	Riparian zones and wetlands protected
gricultural Uses	Not applicable unless decision is made to use lease to control cattle use on eastern side of parcel (see 2011 LMP).	Future Action	N/A	N/A

#### Area-Wide Compliance Monitoring

Date: August 21, 2012 Technician: Bryan Westerberg					
Issue	Corrective Action	Timeframe	Completed?	Comments	
Road Maintenance	<ul> <li>Conduct regular maintenance on the Oneida Project Road including surface blading, dust abatement, snow removal, minor structure replacement, brush removal, culvert cleaning, and hazard tree removal.</li> <li>Maintain Oneida Project Road to prevent pushing sidecast material into riparian fringes along roadside.</li> </ul>	Annual or more frequently as needed.	YES	Initially complete and ongoing	
	Maintain traffic signs along the Oneida Project Road.	Annual	YES	Good condition	
	<ul> <li>Construct a turn-around loop at or near the Day Use Area to improve safety and maneuverability for vehicles along the Oneida Project Road. Provide a sign to indicate campsite availability at the Maple Grove Campground just north of the Day Use Area.</li> </ul>	Fall 2007	YES	Completed 2006	
	Fund law enforcement patrols along the Oneida Project Road May 1 through October 1.	Annual	YES	Completed and ongoing	
	Request that Franklin County cooperate to enforce the OHV ordinance on PacifiCorp land.	2007	YES	Complete and ongoing	
	Implement dust abatement measures along the     Oneida Project Road adjacent on and up to 100 feet     on either side of the Maple Grove and Redpoint     campgrounds from Memorial Day to Labor Day.	Memorial Day through Labor Day	YES	Complete and ongoing	
	<ul> <li>Provide BLM funding to complete improvements on Segment E of the Oneida Project Road including:         <ul> <li>(1) corner improvements;</li> <li>(2) new pullouts;</li> <li>and (3) erosion control measures.</li> </ul> </li> </ul>	Fall 2006	Annual inspection.	Good condition	

#### Area-Wide Compliance Monitoring

Date: August 21, 2012 Technician: Bryan Westerberg						
Issue	Corrective Action	Timeframe	Completed?	Comments		
	Coordinate with the BLM and other public agencies to designate the Oneida Project Road as the only motor vehicle route in the planning area.	Fall 2006	YES	Initially complete and ongoing		
Recreation Maintenance  • Coordinate with Oneida County and other local entities as appropriate to communicate to the public the issues associated with dispersed camping on PacifiCorp-owned land and the rationale for proposed management actions.  • Coordinate with Oneida County and other local entities as appropriate to communicate to the public the issues associated with dispersed camping on PacifiCorp-owned land and the rationale for proposed management actions.		Initially complete and ongoing				
	Redesignate the potential campground site on the Eastside Parcel as Developed Recreation Area, but continue to manage it as Conservation Upland until a feasible plan for campground development is brought forward by the BLM or another public entity.	As appropriate.	No – Future action	N/A 2012		
	<ul> <li>Review status of potential campground on Eastside Parcel and re-classify site as Conservation Upland if no feasible proposal for campground development has been accepted.</li> </ul>	2016	One time, in 2016.	N/A 2012		
	Inspect the planning area and document public use, recreational safety, road maintenance, and environmental impacts per LMP and RTSP.	2011, 2016, 2021, 2026, 2031	5-year interval.	Completed 2011 Recreation use currently appropriate for Oneida Canyon		
	Complete FERC Form 80 to assess recreational use levels.	2012	6-year interval.	Schedule changed – planning in 2012, implement in 2013/2014		

## **Oneida Performance Tracking**

Oneida Plant Performance Tracking  Date: 8-21-2012 Technician: Westerberg Initial Performance Tracking: September 200			ptember 2009	х	Check if DFCs have been reviewed.
Issue	Desired Future Condition	Performance Tracking	GPS/ Photo Pt.	YES/NO	Comments
Public Access	PA1 - Viable recreational uses are maintained and/or improved. (also PA2, PA5, PA6, PA7, VM1, WR1, and WR3.)	Are desired recreation activities occurring without discernible adverse environmental impacts*?  • Are recreation opportunities, rules, and	OP1 (located at Oneida Narrows put-in)	YES	Put-in Looks good/lots of public use
		<ul><li>boating and fishing access evident?</li><li>Has litter/debris been removed?</li><li>Is the portable toilet maintained?</li></ul>	OP2 (located at Day Use Area)	YES	Day use area, excellent
			OP3 (located at "lawn area"	YES	Lawn area in excellent condition
		*Applicable to the Oneida Narrows put-in, the Day Use Area, and the Take-Out and the "lawn area".	OP4 (located at "Oneida take-out"	YES	Take-out looks good.

Eastside Parcel	Performance Tracking				
Date: 8-21-201	2 Technician: Westerberg	Initial Performance Tracking	cking: September 2009 X Check if DF		Check if DFCs have been reviewed.
Issue	Desired Future Condition	Performance Tracking	GPS/ Photo Pt.	YES/NO	Comments
Public Access	PA2 - Disturbed lands are improved to restore healthy vegetated communities. (also PA5, PA6, PA7, PA8, PA9, PA10, VM1, VM3, WR1, WR2, and WR3.)	Is there noticeable improvement in riparian habitat since fire ring rehabilitation and sign placement?	EP1	YES	Riparian area looks excellent. Lots of new growth-both grasses and trees
		<ul> <li>Have fire rings been removed and rehabilitated?</li> <li>Is trampled vegetation in the area recovering?</li> </ul>	EP2	YES	Looks good
Wetland and	WR2 - Riparian impacts associated with ongoing dispersed camping on PacifiCorpagnated to the PAC	Are riparian species, especially shrub and woody species, increasing along the shoreline?	EP3	YES	Riparian looks good, lots of new growth.
Riparian Habitat Management	owned land are eliminated. (also PA2, PA5, PA6, PA7, VM1, VM2, and WR1.)		EP4	YES	Riparian looks good, lots of new growth
			RP3	YES	Lots of growth, both grass and woody. Lots of public use as well. Lots of boaters launching from RP3. Trails being created to water but not really affecting veg. Named "RP" but actually in Eastside parcel
			RP4	YES	Lots of growth, willows and grasses Named "RP" but actually in Eastside parcel

	Redpoint Parcel Performance Tracking  Date: 8-21-2012 Technician: Westerberg Initial Performance Tracking: September 2009				Check if DFCs have been reviewed.
Issue	Desired Future Condition	Performance Tracking	GPS/ Photo Pt.	YES/NO	Comments
Public Access	PA2 - Disturbed lands are improved to restore healthy vegetated communities. (also PA5, PA6, PA7, PA8, PA9, PA10, VM1, VM3, WR1, WR2, and WR3.)	Is there noticeable improvement in riparian habitat since fire ring rehabilitation and sign and gate placement?  • Have fire rings been removed and	RP1	YES	Riparian in good condition, lots of new growth.
		rehabilitated?  • Is trampled vegetation in the area recovering?	RP2	YES	Gates remove and road closed with boulders—riparian looks great, lots of thick grass and forbs.
Wetland and	WR1 - Wetland and riparian resources and river shoreline are buffered and	Are riparian species, especially shrub and woody species, increasing along the shoreline?	RP3	See previous page	Moved to East Side Parcel 2010 because locations are in that parcel.
Riparian Habitat Management	protected. (also PA2, PA5, PA6, PA7, VM1, VM2, and WR2.)		RP4	See previous page	Moved to East Side Parcel 2010 because locations are in that parcel.

## **Oneida Performance Tracking Photos 2012**

**Oneida Plant Parcel** 



OP 1 - 21 August 2012


## **Oneida Plant Parcel**



**Oneida Plant Parcel** 



OP3 - 21 August 2012





**OP4 - 21 August 2012** 

## **East Side Parcel**



EP1 - 21 August 2012





EP2 - 21 August 2012

## **East Side Parcel**



EP3 - 21 August 2012

## **East Side Parcel**



EP4 - 21 August 2012

## **East Side Parcel**



RP 3 - 21 August 2012

#### **East Side Parcel**



RP4 - 21 August 2012

## **Red Point Parcel**



**RP1 - 21 August 2012** 

## **Red Point Parcel**



RP2 - 21 August 2012

# Appendix E

Soda Site Plan Compliance Monitoring and Performance Tracking

# **Soda Compliance Monitoring**

North Agricultural Pa Date: 8-10-12	rrcel Compliance Monitoring Technician: Bryan Westerberg Baseline 2	2009		
Issue	Corrective Action	Timeframe	Completed?	Comments
Public Access	<ul> <li>Use appropriate methods to demarcate PacifiCorp owned lands and public access policies.</li> </ul>	Spring 2009	YES	Initially completed
		Annual	Baseline	Good
	Request placement of hazard signs on the Second Bridge abutment by Caribou County.	Spring 2009	NO	Incomplete
		Annual	YES	No sign – consider barricade
Wanakatian	Undertake appropriate weed control measures in	Spring 2009	YES	Initially completed
Vegetation Management	localized, internal areas.	Annual - also see the Performance Tracking	YES	Weeds generally controlled
	<ul> <li>Cooperate with IDFG in developing sharp-tailed grouse and other wildlife habitat on peninsula.</li> </ul>	Fall 2009	YES	Initially completed 2009-2010
		Annual	YES	Some areas of shrub growth, native grasses
Wetland and	Expand riparian buffers as appropriate and delineate	Fall 2008	YES	Initially completed fall 2008
Riparian Habitat	shoreline buffer.	Annual	YES	Buffers look good overall
Management	Complete the boundary fence along the Northern boundary near PacifiCorp housing area.	Fall 2008	YES	Boundary posts installed
		Annual	YES	Areas that need fencing are fenced
Agricultural Uses	Revise lease to ensure consistency with LMP.	Spring 2009	YES	Initially completed
		As Needed	Ongoing	

North Agricultural Parcel Compliance Monitoring						
Date: 8-10-12	Technician: Bryan Westerberg Baseline 2	2009	1			
Issue	Corrective Action	Timeframe	Completed?	Comments		
	Eliminate grazing from lease.	Spring 2009	YES	Completed – no further action		
		N/A	N/A			
	<ul> <li>Monitor buffers for weed populations expanding from agricultural lease area.</li> </ul>	Spring 2009	YES	Initially completed		
		Annual	YES	Weeds generally controlled, mowing and spraying in 2012		

Morristown Parcel Complia Date: 8-21-2012	nce Monitoring Technician: Bryan Westerberg			
Issue	Corrective Action	Timeframe	Completed?	Comments
Public Access	<ul> <li>Use appropriate methods to demarcate</li> <li>PacifiCorp owned lands and public access</li> </ul>	Spring 2009	YES	Initially completed
Public Access	policies.	Annual	YES	Good
	<ul> <li>Maintain fence and boundary post condition on all boundaries, particularly north of the highway.</li> </ul>	Spring 2009	YES	Initially completed
	all boundaries, particularly north of the highway.	Annual	YES	Fences good
	<ul> <li>Install gate with walk-in access at the Morristown site to prevent motorized access to the reservoir</li> </ul>	Summer 2009	YES	complete
	beyond.	Annual	YES	Plans to add more fencing and boulder placement fall 2012 to deal with people driving around gate
	<ul> <li>Improve the signage at the Morristown Historical Site to address safety and liability concerns.</li> </ul>	Summer 2009	NO	No signage at site
		Annual	YES	
	<ul> <li>Request the Caribou County cooperate to improve maintenance of the toilet facility at the Oregon Trail Park and Marina.</li> </ul>	Spring 2009	YES	Initially completed
		Annual	YES	Looks good
	<ul> <li>Eliminate agricultural lease on 10-acre property east of marina.</li> </ul>	Spring 2009	YES	Initially completed
	cast of marina.	Annual	YES	Weeds generally controlled
	<ul> <li>If a property with higher wildlife values becomes available for exchange, seek to trade or sell isolated and land-locked property north of the golf course, perhaps to the BLM or adjacent landowners.</li> </ul>	Summer 2009	Ongoing	Incomplete
		Annual	N/A	IDFG asked that this parcel remain or be protected – No action in 2012
Vegetation Management	<ul> <li>Undertake appropriate weed control measures in localized, internal areas, particularly around the</li> </ul>	Spring 2009	YES	Initially completed
getation management	Morristown Historical Site.	Annual – also see Performance Tracking	YES	Weeds generally controlled
	Consult with IDFG on possible vegetation enhancement on Conservation Lands to improve	Summer 2009	YES	Initially completed
	wildlife habitat.	As Needed	Ongoing	Not highest initial priority.

Morristown Parcel Compliance Monitoring Date: 8-21-2012 Technician: Bryan Westerberg								
Issue	Corrective Action	Timeframe	Completed?	Comments				
				Potential for future project.				
Wetland and Riparian	<ul> <li>Eliminate shoreline grazing through fencing and lease revision.</li> </ul>	Fall 2008	YES	Initially completed				
Habitat Management		Annual	YES	No grazing				
Agricultural Uses	Eliminate lease to ensure consistency with LMP.	Spring 2009	YES	Initially completed				
		N/A	.N/A					

Date: 8-21-2012	mpliance Monitoring Technician: Bryan Westerberg		1	
Issue	Corrective Action	Timeframe	Completed?	Comments
Public Access	<ul> <li>Use appropriate methods to demarcate PacifiCorpowned lands and public access policies.</li> </ul>	Spring 2009	YES	Initially completed
		Annual	YES	More new fencing in 2012
	Close the vehicle access to the dispersed campsites on the river's northern and southern shores using	Summer 2009	YES	New fencing and gate placement planned fall 2012
	rocks or fences.	Annual	YES	Lots of public use and access on south side, fencing and gating will be completed fall 2012
	<ul> <li>Fence out adjacent owners who are using PacifiCorp land for an extension of their backyards.</li> </ul>	Spring 2009	YES	Initially completed
	,	Annual	YES	Still no use
	Remove the existing fire rings at the undesignated campsites and monitor to ensure natural vegetation	Summer 2009	YES	Initially completed
	returns.	Annual	YES	Lots of roads, camp areas being created. Fencing scheduled
Vegetation	Consult with IDFG on possible vegetation enhancement on conservation lands to improve	Fall 2009	YES	Initially completed
Management	wildlife habitat.	As needed	Ongoing	Not highest initial priority. Potential for future project.
	Undertake appropriate weed control measures along the road and enforce lessee weed control	Spring 2009	YES	Woods generally centralled
	lease provisions in cultivated areas.	Annual	YES	Weeds generally controlled
Wetland and Riparian Habitat Management	<ul> <li>Complete shoreline buffer posting along south side of the river.</li> </ul>	Fall 2009	YES	Complete
		Annual	YES	Good
	Place vehicle barriers where necessary.	Fall 2009	YES	More barrier placement scheduled for fall 2012
		Annual	YES	New roads being created.

Bear River Parcel Compliance Monitoring Date: 8-21-2012 Technician: Bryan Westerberg							
Issue	Corrective Action	Timeframe	Completed?	Comments			
	Revise leases to ensure consistency with LMP.	with LMP. Spring 2009		Initially completed			
Agricultural Uses		As needed	Ongoing				
	<ul> <li>Request that the lessee remove unauthorized fuel storage tanks from PacifiCorp property.</li> </ul>	Spring 2009	YES	Completed			
		Annual	YES	No change			
	<ul> <li>Monitor buffers for weeds expanding from agricultural lease area.</li> </ul>	Summer 2009	YES	Woods generally centralled			
		Annual	YES	Weeds generally controlled			

South Agricultural Parcel Compliance Monitoring						
Date: 8-21-2012	Technician: Bryan Westerberg					
Issue	Corrective Action	Timeframe	Completed?	Comments		
Public Access	<ul> <li>Use appropriate methods to demarcate PacifiCorp- owned lands and post public access policies.</li> </ul>	Spring 2009	YES	Initially complete		
		Annual	YES	Public Access signs and rules installed		
	<ul> <li>Create a new parking area on the east end of the dirt track to facilitate recreation use.</li> </ul>	Fall 2009	YES	Initially complete		
		Annual	YES	More fencing added in 2012		
	Grant a perpetual easement for the landowner whose driveway crosses the parcel or pursue land disposition with deed restrictions for the three parcels near Larson Road.	Summer 2009	NO	Incomplete - 2/3 done		
		Ongoinhg	YES	Sold driveway parcel and one other; last parcel sale incomplete		

South Agricultural Parc Date: 8-21-2012	South Agricultural Parcel Compliance Monitoring  Date: 8-21-2012 Technician: Bryan Westerberg						
Issue	Corrective Action	Timeframe	Completed?	Comments			
	Monitor the residential development to ensure no trespass or new encumbrances.	Summer 2009	YES	Ongoing			
	·	Annual	YES	Good			
	Pursue land exchanges with private landowners to consolidate PacifiCorp ownership patterns and land	Fall 2009	YES	Initially complete in 2009: Trade completed O. Gunnell. D. Gunnell completed lease exchange			
	management practices.	As needed	YES	2012 – No change			
Vegetation	<ul> <li>Undertake appropriate weed control measures along the road in areas not under lease, and enforce lessee weed control lease provisions in cultivated areas.</li> <li>Consult with IDFG for possible vegetation enhancements on Conservation Lands.</li> </ul>	Summer 2009	YES	Initially completed			
Management		Annual	YES	Weeds generally controlled			
		Fall 2009	YES	Initially completed			
		Annual	Ongoing	Not highest initial priority. Potential for future project			
Wetland and	<ul> <li>Expand shoreline buffer as required to meet LMP and License objectives in cultivated areas.</li> </ul>	Fall 2009	YES	Initially completed			
Riparian Habitat Management		Annual	YES	Buffers look good, roads being created, fencing scheduled			
Agricultural Uses	Revise leases to ensure consistency with LMP.	Spring 2009	YES	Initially completed			
•		As needed	YES	N/A			

#### **Alexander Parcel Compliance Monitoring**

Date: 8-21-2012 Technician: Bryan Westerberg

Date: 8-21-2012	Technician: Bryan Westerberg		T T	
Issue	Corrective Action	Timeframe	Completed?	Comments
Public Access	<ul> <li>Use appropriate methods to demarcate PacifiCorpowned lands and post public access policies.</li> </ul>	Fall 2009	YES	Initially completed
		Annual	YES	Ongoing
	<ul> <li>Close the unauthorized campsites near the reservoir's shore to vehicle access by ensuring that</li> </ul>	Spring 2009	YES	Initially completed
	the gate is locked; add a pedestrian walk-through gate to facilitate recreation access. Consider future alternative use of camp areas (see below).	Annual	YES	No vehicle access
	<ul> <li>Remove existing fire rings and litter at the unauthorized campsite.</li> </ul>	Summer 2009	YES	Initially completed
	unauthorized campsite.	Annual	YES	New fire rings have been built, lots of public use, rope swings, garbage, camping activities
	<ul> <li>Pursue exchange of western and eastern parcels with BLM.</li> </ul>	Fall 2009	NO	Incomplete
		Ongoing		Working with BLM; check progress in 2012
<u> </u>	<ul> <li>Consider offering a future lease for the camping site to the BLM or State of Idaho for a managed campground.</li> </ul>	Future Activity	NO	Incomplete – future activity
		As needed	N/A	N/A - 2012
Vegetation	Undertake appropriate weed control measures in localized areas in the parcel.	Spring 2009	YES	Initially completed
Management	localized alleas in the parcel.	Annual	YES	Weeds generally controlled
	<ul> <li>Eliminate vehicle access to parcel and remove fire rings to reduce fire danger.</li> </ul>	Spring 2009	YES	Initially complete
	rings to reduce the danger.	Annual	YES	Fire rings
Wetland and Riparian Habitat Management	Reduce shoreline impact by closing campsite to vehicle access.	Spring 2009	YES	Initially completed
	vernote access.	Annual	YES	Shoreline impacts continue
	<ul> <li>Monitor recreation impacts to shoreline per the RTSP.</li> </ul>	Summer 2014, 2019, 2024, 2029	NO	N/A 2012

Alexander Parcel Compliance Monitoring Date: 8-21-2012 Technician: Bryan Westerberg							
Issue	Corrective Action	Timeframe	Completed?	Comments			
		Every 5 years	N/A				
Agricultural Uses	(No agricultural uses are authorized on the parcel.)	N/A					
		N/A					

# **Soda Performance Tracking**

North Agricultu Date: 8-29-201	ral Parcel Performance Tracking 2 Technician: Bryan Westerberg	Initial Performance Tracking: Fall 2009		Х	Check if DFCs have been reviewed
Issue	Desired Future Condition	Performance Tracking	GPS/ Photo Pt.	YES/NO	Comments
Vegetation Management	VM3-habitats such as sagebrush steppe are enhanced and protected. (Also VM1, VM2)	Are upland brush communities healthy, diverse in plant composition, and minimally affected by invasive species?  • Are desired plants established? • Are weedy and invasive species	NA 1 (south of road just inside western edge of parcel)	YES	Looks good 2012
		decreasing?	NA2 (on peninsula)	YES	Weeds generally controlled, some shrub growth-native grasses
Wetland and Riparian Habitat Management	WR1 – Wetland and riparian resources, and reservoir shorelines are buffered, posted, and protected. (Also WR2, WR3, WR4)	Are areas along the reservoir's edge and waterways formerly impacted by cultivation or livestock minimally affected by invasive plants, and is bare ground being replaced by desired grasses and forbs?  • Are desired plants being reestablished? • Are weedy species reasonably sparse and being managed appropriately? • Is there an adequate buffer of healthy riparian vegetation along the water's edge? • Are fences established where necessary and are they preventing livestock trespass but not obstructing use by wildlife?	NA3  (east of Second Bridge Road between Alexander Road and Second Bridge Day Use Area)	YES	Buffer was mowed in summer to help with weed control, grasses are reestablishing, buffer looks good

North Agricultu Date: 8-29-201	ral Parcel Performance Tracking 2 Technician: Bryan Westerberg	Initial Performance Tracking: Fall 2009		Х	Check if DFCs have been reviewed
Issue	Desired Future Condition	Performance Tracking	GPS/ Photo Pt.	YES/NO	Comments
Agricultural Uses	AU1 – Activities on leased land are consistent with the objectives of the Agreement, the LMP, and Other resource management plans and meet lease stipulations.  (Also AU4)	Are agricultural practices appropriate for leased parcels?  • Are agricultural operations limited to the area designated for agriculture?  • Is soil loss minimized during tillage and are weeds appropriately managed?	NA 4  (Northeast of employee residence area along upland buffer)	YES	Grasses very thick and tall. Weeds generally controlled-buffer looks good

Morristown Performance B-29-2012	ormance Tracking Technician: Bryan Westerberg	Initial Performance Tracking: Fall 2009		Х	Check if DFCs have been reviewed
Issue	Desired Future Condition	Performance Tracking	GPS/ Photo Pt.	YES/NO	Comments
Public Access	PA2 – Lands disturbed by recreation or public uses are improved to reclaim healthy vegetation communities.  (Also PA3, PA4, PA6, PA7, PA9, VM1, VM2, VM3, WR1, WR2, WR3.)	Are areas formerly impacted by trespassing vehicles and inconsiderate users being accessed only by pedestrians, minimally affected by vandalism, and are weedy and invasive species decreasing?  • Does signage indicate proper use?	MO 1 (at Morristown Historical Site)	NO	Vehicle access taking place. No signs. Fencing, signage, and boulder placement scheduled for fall 2012
		<ul> <li>Are fences in place to protect historic structures?</li> <li>Are vehicles prevented from accessing reservoir shoreline?</li> <li>Are visitor facilities being maintained appropriately?</li> </ul>	MO2 (at Oregon Trail Park and Marina)	YES	Looks good

Morristown Perf	ormance Tracking				7
Date: 8-29-2012	Technician: Bryan Westerberg	Initial Performance Tracking: Fall 2009		Х	Check if DFCs have been reviewed
Issue	Desired Future Condition	Performance Tracking	GPS/ Photo Pt.	YES/NO	Comments
Wetland and Riparian Habitat Management	WR1 – Wetland and riparian resources, spring complexes, and the river shoreline are buffered and protected. (Also WR3, VM1, VM2.)	Are areas along the reservoir's edge and waterways formerly impacted by livestock or vehicles minimally affected by invasive plants, and are desired grasses and forbs increasing?  • Are desired plants being reestablished?  • Are weedy species reasonably sparse	MO3  (North of Highway 30 and west of the reservoir inlet)	YES	Looks good, weeds generally controlled
		<ul> <li>and being managed appropriately?</li> <li>Is there an adequate buffer of healthy riparian vegetation along the water's edge?</li> <li>Are fences established where necessary and are they preventing livestock trespass but not obstructing use by wildlife?</li> </ul>	MO4 (South of Highway, south edge of golf course)	YES	Looks good

Bear River Parcel I Date: 8-29-2012	Performance Tracking Technician: Bryan Westerberg	Initial Performance Tracking: Fall 2009		Х	Check if DFCs have been reviewed
Issue	Desired Future Condition	Performance Tracking	GPS/ Photo Pt.	YES/NO	Comments
Public Access	PA2 – Lands disturbed by recreation or public uses are improved to reclaim healthy vegetation communities.  (Also PA3, PA4, PA6, PA7, PA9, VM1, VM2, VM3, WR1, WR2, WR3.)	Are areas formerly impacted by trespassing vehicles and inconsiderate users being accessed only by pedestrians, minimally affected by vandalism, and are weedy and invasive species decreasing?  Does signage indicate proper use? Is the area minimally affected by flammable material storage? Are vehicles prevented from accessing river and reservoir shorelines? Are sites along the river formerly used by campers returning to a desired state?	BR 1  (north of Bear River along Big Springs Rd adjacent to cultivated field)	YES	Looks good, old fences removed
			BR2  (along dirt track to communicatio n tower south of BR and east of Reservoir Rd)	NO	Lots of new dirt tracks being created. Camp sites being established. Heavy use. Fencing and gates being scheduled fall 2012
Agricultural Uses	AU1- Activities on leased land are consistent with the objectives of the Agreement, the LMP, and other resource management plans and meet lease stipulations.  (Also VM1, VM2, VM3, WR1, and AU4.)	Are agricultural practices appropriate for leased parcels?  • Are agricultural operations limited to the area designated for agriculture?  • Are areas formerly leased but now designated Conservation Land returning to desired grasses and shrubs, dominated by native species?	BR3 (between field and steep riparian area in southernmost lease and along east side of Bear River)	YES	Looks good

South Agricultural Date: 8-29-2012	Parcel Performance Tracking Technician: Bryan Westerberg	Initial Performance Tracking: Fall 2009		х	heck if DFCs have been reviewed
Issue	Desired Future Condition	Performance Tracking	GPS/ Photo Pt.	YES/NO	Comments
Public Access	PA2 – Lands disturbed by recreation or public uses are improved to reclaim healthy vegetation communities.  (Also PA3, PA4, PA6, PA7, PA9, VM1, VM2, VM3, WR1, WR2, WR3.)	Are areas formerly impacted by trespassing vehicles and inconsiderate users being accessed only by pedestrians, minimally affected by vandalism, and are weedy and invasive species decreasing?  • Does signage indicate proper use? • Are vehicles prevented from accessing reservoir shorelines?	SA1  (northeast of the new parking area north of Reservoir Road on the east end of the former 0.8 mile loop)	YES	New fencing to contend with public still driving to shoreline. Rules and signage installed.
Wetland and Riparian Habitat Management	WR – 1 Wetland and riparian resources, and reservoir shorelines are buffered, posted, and protected. (Also WR2, WR3, WR4.)	Are areas along reservoir edges and waterways formerly impacted by cultivation or recreation users minimally affected by invasive plants and are desired grasses, forbs, and shrubs becoming reestablished?  • Are desired plants being reestablished?  • Are weedy species reasonably sparse and being managed appropriately?  • Is there an adequate buffer of healthy riparian vegetation along the water's edge?  • Are fences established where necessary and are they preventing vehicle trespass but not obstructing use by wildlife?	SA2 (northwest of Second Bridge Road approximately 0.75 miles from the west end)	YES	Looks good, buffer grass very tall

South Agricultural Parcel Performance Tracking					
Date: 8-29-2012	Technician: Bryan Westerberg	Initial Performance Tracking: Fall 2009		хс	heck if DFCs have been reviewed
Issue	Desired Future Condition	Performance Tracking	GPS/ Photo Pt.	YES/NO	Comments
Agricultural Uses	AU1 – Activities on leased land are consistent with the objectives of the Agreement, the LMP, and Other resource management plans and meet lease stipulations.  (Also AU4)	Are agricultural practices appropriate for leased parcels?  • Are agricultural operations limited to the area designated for agriculture?  • Is soil loss minimized during tillage and are weeds appropriately managed?	SA 3  (south side of second bridge road approximately 1 mile west of bridge over Bear River)	YES	Looks good

Date: 8-29-2012	Technician: Bryan Westerberg	Initial Performance Tracking: Fall 2009		X Cł	neck if DFCs have been reviewed
Issue	Desired Future Condition	Performance Tracking	GPS/ Photo Pt.	YES/NO	Comments
Public Access	PA2 – Lands disturbed by recreation or public uses are improved to reclaim healthy vegetation communities.  (Also PA3, PA4, PA6, PA7, PA9, VM1, VM2, VM3, WR1, WR2, WR3.)	Are areas formerly impacted by trespassing vehicles and unauthorized camping being accessed only by pedestrians, minimally affected by vandalism, and are weedy and invasive species decreasing?  • Does signage indicate proper use? • Are vehicles prevented from accessing the interior of the parcel? • Is the former campground minimally affected by litter and debris?	AL1 (along the dirt track near the center of the former camp ground)	NO	Camping and fire rings, rope swing platform, heavy foot traffic, and recreation activities. Litter is becoming an issue. Lots of erosion into reservoir. Rules signs to be installed. Consult with county for garbage container and clean up—ongoing maintenance and future use planning.
Wetland and Riparian Habitat Management	WR – 1 Wetland and riparian resources, and reservoir shorelines are buffered, posted, and protected. (Also WR2, WR3, WR4.)	Are areas along reservoir edges and waterways formerly impacted by recreation users minimally affected by invasive plants and are desired grasses, forbs, and shrubs becoming reestablished?  • Are desired plants being reestablished?  • Are weedy species reasonably sparse and being managed appropriately?  • Is there an adequate buffer of healthy riparian vegetation along the water's edge?  • Are fences established where necessary and are they preventing vehicle trespass but not obstructing use by wildlife?  • Are recreation users (fishers) having minimal impact?	AL2  (near the base of the peninsula providing access to the south end of the former Second Bridge)	YES	Looks good

# **Soda Performance Tracking Photos 2012**

## North Agricultural Parcel



NA 1 – 23 September 2012



NA 2 – 23 September 2012



NA 3 – 23 September 2012



NA 4 – 23 September 2012

#### **Morristown Parcel**



MO 1 – 23 September 2012



MO 2 – 23 September 2012



MO 3 – 23 September 2012



MO 4 – 23 September 2012

#### **Bear River Parcel**



BR 1 – 23 September 2012



BR 2 – 23 September 2012



BR 3 – 23 September

South Agricultural Parcel



SA 1 – 23 September 2012



SA 2 – 23 September 2012



SA 3 – 23 September 2012

#### **Alexander Parcel**



AL 1 – 23 September 2012



AL 2 – 23 September 2012.



## **Grace Dam and Last Chance Site Plan Compliance Monitoring**

**Last Chance Parcel Compliance Monitoring** 

Date: 8-28-2012 Technician: Bryan Westerberg Baseline 2010

Issue		Corrective Action	Timeframe	Completed?	Comments
Public Access	•	Use appropriate methods to determine and demarcate PacifiCorp-owned lands and allowed	Summer 2009	YES	Boundaries marked.
rubiic Access		public access.	Annual	YES	Looks good
	•	Ensure gate, fence, and fence post condition on all boundaries where natural features don't provide	Summer 2009	YES	Initially completed in 2011
		adequate boundary delineation and protection from livestock and vehicle trespass.	Annual	YES	Fence good, some repairs scheduled fall 2012
	Establish and maintain gates on unimproved roads unsuitable for public motorized access.		Fall 2009	YES	NOTE: proposed gates on northwest property were replaced with cattle guards 2010.
Vegetation		Revise the weed control contract to include backpack spraying and other appropriate	Spring 2009	YES	Initially completed
Management		techniques.	Annual	YES	Weeds generally controlled
	Reseed the upland area where livestock have  damaged ground above the rome leading to the old	Fall 2009	YES	Initially completed	
		damaged ground above the ramp leading to the old ford to native grasses and forbs.	Annual	YES	Conditions improving, new native growth, decreasing weeds
Wetland and Riparian Habitat	•	Secure the ramp leading down to the old ford at the north end of the parcel to prevent trespassing livestock from accessing the river's edge.	Summer 2009	YES	Property boundary is fenced and cattle guards on road are in place. New fence along river.
Management	•	Reseed and replant the riparian area where	Fall 2009	YES	Initially completed
		livestock have damaged riparian areas at the old ford.	Annual	YES	Looks good, lots new shrub growth, weeds being controlled
Agricultural	•	Renegotiate leases to limit lessees to one annual cut of alfalfa, leaving the balance for wildlife.	Spring 2009	YES	Initially completed
Uses		cut of aliana, leaving the balance for wildlife.	Annual	YES	One cut in 2012

#### **Grace Dam Parcel Compliance Monitoring**

Date: 8-21-2012 Technician: Bryan Westerberg

Date: 8-21-201	L <b>2</b>	Technician: Bryan Westerberg			
Issue		<b>Corrective Action</b>	Timeframe	Completed?	Comments
	•	Use appropriate methods to determine and	Summer 2009	YES	Initially completed
Public Access		demarcate PacifiCorp-owned lands and allowed public uses.	Annual	YES	
	•	Ensure fence and fence post condition on	Summer 2009	YES	Initially complete
		boundaries as necessary to control trespass OHV and livestock grazing.	Annual	YES	Area recovering, fence is done on the south
	•	Post "No Trespassing" and ownership signs on the west side under the Highway 34 bridge to	Summer 2009	NO	Incomplete
		discourage public access to the Project Operations land west of the bridge and to protect the riparian habitat.	Annual	YES	No signs or other barriers in place, scheduled for fall 2012.  Areas that are currently fenced will be maintained in the future.
	<ul> <li>Complete the signage and facilities at the Black Canyon put-in with: (1) recreational rules signs; (2)</li> <li>"Part 8" signs; (3) a "Stop" sign; (4) "No Fires" signs</li> </ul>	Spring 2009	YES	New rule signs installed – initially complete	
		(5) "Speed Limit 10 mph" signs; (6) "Pack It In, Pack It Out" signs; (7) a portable toilet placed and maintained spring and summer at the put-in.	Annual	YES	Signage complete
	•	Maintain the parking areas according to RTSP	Spring 2009	YES	Initially completed
		standards (p. 29).	Ongoing	YES	Appears well maintained.
	•	Provide overflow parking area if boater use exceeds capacity of gravel parking area.	Future activity	NO	Not needed at this time
		capacity of graver parking area.	Annual	N/A	N/A
	•	Maintain boat access at the Grace Dam put-in and	Spring 2009	YES	Initially completed
		consider placing rocks in river to create eddy for safer boat launch.	Ongoing	YES	Boat access available. Eddy necessary
	•	Inspect the recreation site periodically (every 5 years, per LMP and RTSP) for signs of environmental damage to adjacent sensitive habitats designated as Conservation shoreline buffers, and appropriate steps will be taken if damage is detected.	Spring 2014, initially	N/A	Not applicable in 2012.
	•	Install boulders or other barriers to prevent vehicles from accessing the area under the bridge to reduce loitering and littering.	Fall 2009	NO	Incomplete. Barriers in place on the east side, no barriers on west side, scheduled for fall 2012

#### **Grace Dam Parcel Compliance Monitoring** Date: 8-21-2012 **Technician: Bryan Westerberg Corrective Action** Timeframe Completed? Issue Comments Undertake appropriate weed control measures along the riparian zone and project roads as well as Vegetation Spring 2010 Weeds generally controlled. YES in localized, internal areas. Management Discontinue grazing on small (approximately 1-acre) Spring 2009 Incomplete NO parcel north of residence and east of Grace Dam to Horse grazing, temporary electric fence in place. allow revegetation of riparian strip. Annual NO Additional followup needed in 2012 No agricultural uses. **Agricultural Uses** Spring 2009 No permitted use; see previous comment (above) YES

Flowline Parcel Compliance Monitoring Date: 8-21-2012 Technician: Bryan Westerberg						
Issue		Corrective Action	Timeframe	Completed?	Comments	
Public Access			Summer 2009	YES	Boundaries are marked	
Public Access	public acces	PacifiCorp-owned lands and allowed s.	Annual	YES	Consider options for public access signage.	
	Determine where public will be prohibited from access to Project Operations lands around flowline and surge tank because of unsafe conditions (e.g., ponds, escarpments, and piles of debris). Ensure	Spring and Summer 2009	NO	Incomplete		
	condition or unauthorize	appropriate signage and fence and fence post condition on all boundaries to prevent unauthorized public access, trespass grazing, and OHV access.	Annual	YES	No signage or fencing in place to regulate public access or use at surge tank, on 5-ac or 47-ac parcels or along much of flowline. Consideration of "pedestrian access only" and "no shooting" signs in 2012.	
	Negotiate easement with Last Chance Canal Company for catch basin at end of canal to require appropriate hazard warnings around the basin, near debris piles, and at the escarpment. Ensure that posted warnings are maintained by the canal company.	r catch basin at end of canal to require	Fall 2009	NO	Incomplete	
		Annual	YES	Easement competed with Don Gilbert. Signage TBD in 2012		
	Notify party	using the 47-acre triangular parcel	Spring 2009	YES	Initially completed	

## Flowline Parcel Compliance Monitoring Date: 8-21-2012 Technic

Date: 8-21-2012 Technician: Bryan Westerberg

Date: 8-21-2012	Technician: Bryan Westerberg			
Issue	Corrective Action	Timeframe	Completed?	Comments
	without a lease for grazing horses to remove livestock.	Annual	YES	No grazing 2012
Vegetation	Monitor 47-acre triangular parcel previously used	Fall 2009	YES	Initially completed
Management	by horses; reseed if necessary to improve wildlife habitat.	Annual	YES	No recent livestock use apparent - wildlife use. Seeding unnecessary at present.
	Clean up 5 acres previously used by others as dumping ground; seek opportunities for disposal,	Fall 2009	YES	Clean up complete, structures still remain
	including sale or exchange with Caribou County for road maintenance material storage.	Annual	YES	Continue to work on this
	Where necessary, revegetate the disturbed uplant around the surge tank that are not included in	s Fall 2009	YES	Initially completed
	agriculture leases with native upland grasses and forbs.	Annual	YES	No evidence of reseeding around surge tank. Unnecessary at this time.
	Undertake appropriate weed control measures along the flowline and in localized, internal areas.	Spring 2010	YES	Initially completed
	aiong the nowline and in localized, internal areas.	Annual	YES	Weeds generally controlled
Wetland and Riparian Habitat Management	As long as the wet areas under the flowline are no being grazed, no other action is required.	Spring 2009	YES	No grazing apparent.
Agricultural Uses	Dispose of properties east of the current flowline along the old flowline alignment that are in the	Summer 2009	NO	Incomplete
	middle of cultivated fields and owned by a single landowner to that landowner by sale or exchange.	Ongoing	NO	Need to advance this issue
	Negotiate updated lease terms with farmers cultivating the narrow strips west of the flowline	Spring 2009	NO	Incomplete
	and near the surge tank.	Ongoing	NO	Need to advance this issue

## **Grace Dam and Last Chance Performance Tracking**

Last Chance Performance Tracking  Date: 8-30-2012 Technician: Bryan Westerberg, Initial Performance Tracking: October 8, 2010  X heck if DFCs have been reviewed.					
Issue	Desired Future Condition	Performance Tracking	GPS/ Photo Pt.	YES/NO	Comments
Public Access	PA2 – Lands disturbed by recreation or other public uses are improved to reclaim healthy vegetation communities. (Also PA3, PA6, VM1, VM2, VM3,	Are areas formerly damaged by trespassing livestock free of invasive plants, and is bare ground being replaced by native grasses and forbs?  • Are native plants being reestablished on the	LC1 (at top of ramp leading to old ford)	YES	No grazing, weeds under control. Seeded area has new growth of native grasses.
	WR1, WR2.)	uplands above, the ramp, and the riparian zone adjacent to, the old river ford on the west side of the river?  • Has the extent of bare ground been reduced enough to minimize soil erosion?  • Has the fence around the old ford been removed so as not to obstruct use of the riparian zone by wildlife?	LC2 (on west side of river at old ford)	YES	Weeds under control, lots of native shrub growth. Willows, native grasses increasing. No grazing. Looks very good compared to previous years
Vegetation Management	VM3 - habitats such as sagebrush- steppe are enhanced and protected. (Also VM1, VM2.)	Are sagebrush-steppe and mountain brush communities healthy, diverse in plant composition, and free of invasive species?  • Are native plants established and free of invasive species?	LC3 (on western edge of agricultural field at narrowest point in southwest piece)	YES	Sagebrush-steppe community healthy. Weeds still pervasive, especially along edge of fields. Abundance of native vegetation increases away from edge of fields. Musk thistle, Japanese brome, and cheat grass apparent.
			LC4 (on east side of river at old ford)	YES	Weeds still present, but decreasing in size and density, lots of native growth

Last Chance Performance Tracking Date: 8-30-2012 Technician: Bryan Westerberg, Initial Performance Tracking: October 8, 2010  X heck if DFCs have been reviewed.					
Issue	Desired Future Condition	Performance Tracking	GPS/ Photo Pt.	YES/NO	Comments
Agricultural Uses	AU1 - Activities on leased land are consistent with the objectives of the Agreement, the LMP, and other resource management plans and meet lease stipulations.  (Also AU4.)	of the parcels and helping to support wildlife?  • Are agricultural operations limited to the area designated for agriculture?  • Are crops limited to alfalfa, and is only the first cut removed, leaving the balance for wildlife?  • Is soil loss minimized during tillage, and are weeds appropriately managed?	LC5 (on east side of river within agricultural field)	YES	Agricultural practices appear to be appropriately confined. Crops limited to alfalfa and not cut recently. Minimal soil loss evident.
			LC6 (on west side of river within agricultural field)	YES	Agricultural practices appear to be appropriately confined. Crops limited to alfalfa and not cut recently. Minimal soil loss evident.

	ormance Tracking Technician: Bryan Westerberg	Initial Performance Tracking: October 8, 2010		X Check	Check if DFCs have been reviewed.		
Issue	Desired Future Condition	Performance Tracking	GPS/ Photo Pt.	YES/NO	Comments		
Public Access	PA1 - Viable recreational uses are maintained and/or improved. (Also PA2, PA3, PA4, PA6, PA7, VM1, VM2, VM3, WR1, WR2, WR3, WR4)	Are established recreation areas receiving substantial use, and do these visitors have a minimal impact?  • Is there evidence of boaters taking advantage of the developed recreation site for whitewater boating at appropriate flows?  • Are soil and vegetation impacts limited to the parking area, put-in ramp, and narrow strips around roadways?	GD1 (on north side of parking area east of Highway 34 bridge and south of river)	YES	Boaters did take advantage of the launch site during spring and summer of 2012. Soil and vegetation impacts appear to be minimal. ATV use from the south, trail being established to river, more fencing scheduled in fall 2012		
	PA2 – Lands disturbed by recreation or other public uses are improved to reclaim healthy vegetation communities. (Also PA3, PA6, VM1, VM2, VM3, WR1, WR2.)	Are upland areas formerly damaged by trespassing livestock and OHV use free of invasive plants, and is bare ground being replaced by native grasses and forbs?  • Are native plants being reestablished? • Are weedy species reasonably sparse and being managed appropriately? • Is the percentage of bare ground small enough to minimize soil erosion? • Have fences been established, and are they preventing livestock trespass but not obstructing use by wildlife?	GD2 (along east side of flowline, south of river, and west of Highway 34 bridge)	YES	Area is improving, less ATV use, weeds decreasinglots of grass		

	ormance Tracking Technician: Bryan Westerberg	Initial Performance Tracking: October 8, 2010		X Check	if DFCs have been reviewed.
Issue	Desired Future Condition	Performance Tracking	GPS/ Photo Pt.	YES/NO	Comments
Vegetation Management	VM3 - habitats such as sagebrush steppe are enhanced and protected. (Also VM1, VM2.)	Are areas in uplands relatively free of weeds and composed of a healthy mix of native grasses, forbs, and shrubs?  • Are weedy species reasonably sparse and being managed appropriately?  • Are native plants being reestablished?  • Have fences been established, and are they preventing livestock trespass but not obstructing use by wildlife?	GD3 (south of road to recreation parking area and east of Highway 34)	YES	Looks good, weeds generally controlled, ATV use through cut fence, trail to river- consider more fencing
Wetland and Riparian Habitat Management	WR1 - Wetland and riparian resources, spring complexes, and the river shoreline are buffered and protected. (Also WR2,WR3, WR4.)	Are areas along waterways formerly damaged by livestock free of invasive plants, and is bare ground being replaced by native grasses and forbs?  • Are native plants being reestablished?  • Are weedy species reasonably sparse and being managed appropriately?  • Is there an adequate buffer of healthy riparian vegetation along the water's edge?  • Have fences been established and are they	<b>GD4</b> (east of dam and north of residence near water's edge)	NO	East of residence has heavy grazing to water's edge—weeds are an issue
		preventing livestock trespass but not obstructing use by wildlife?  • Are recreation users (fishers) having minimal impact on the riparian zone north of the river and west of the Highway 34 bridge?	GD5 (on north side of river and midway between Highway 34 and old RR bridge)	NO	Trespass grazing most of the summer, lots of weeds, ongoing working with adjacent landowner to deal with trespass grazing

Flowline Performance Tracking Date: 9-5-2012 Technician: Bryan Westerberg Initial Performance Tracking: October 8, 2010  X Check if DFCs have been reviewed.							
Issue	Desired Future Condition	Performance Tracking	GPS/ Photo Pt.	YES/NO	Comments		
Public Access	PA1 - Viable recreational uses are maintained and/or improved. (Also PA2, PA3, PA4, PA5, PA6, PA7, VM1, VM2, VM3)	Does public use of the 5- acre and 47-acre Upland Conservation areas have a minimal impact?  • Is there evidence of hunters and others utilizing the conservation areas appropriately?  • Is there evidence of wildlife taking advantage of the available habitat?	FL1 (west edge of 5-acre triangular parcel at junction of One Mile Road and Varley Road) FL2	YES	Little evidence of significant public use.		
		<ul> <li>Are soil and vegetation impacts minimal and vegetation cover for upland birds and other species adequate?</li> </ul>		YES	Little evidence of significant public use. Wildlife use includes scat from marmots and coyote, badger cadaver, grouse scat. Deer can be observed year round on the 47- acre parcel.		
Vegetation Management	VM3 - habitats such as sagebrush steppe are enhanced and protected. (Also VM1, VM2.)	Are areas in uplands relatively free of weeds and composed of a healthy mix of native grasses, forbs, and shrubs?  • Are weedy species reasonably sparse and being managed appropriately?  • Are native plants being reestablished?  • Have fences been established, and are they preventing livestock trespass but not obstructing use by wildlife?	FL3 (in uplands west of surge tank)	YES	Looks good, weeds generally controlled.		

	Flowline Performance Tracking Date: 9-5-2012 Technician: Bryan Westerberg Initial Performance Tracking: October 8, 2010  X Check if DFCs have been reviewed.						
Issue	Desired Future Condition	Performance Tracking	GPS/ Photo Pt.	YES/NO	Comments		
Agricultural Uses	AU1 - Activities on leased land are consistent with the objectives of the Agreement, the LMP, and other resource management plans. (Also AU4.)	Are agricultural practices appropriate for the leased parcels?  • Are agricultural operations limited to the area designated for agriculture?  • Is soil loss minimized during tillage, and are weeds appropriately managed?	<b>FL4</b> (in fields west of flowline and west of River Road)	YES	Looks good.		

### **Grace Dam and Last Chance Performance Tracking Photos 2012**



LC 1 – 28 August 2012



LC 2 – 28 August 2012



LC 3 – 28 August 2012



LC 4 – 28 August 2012



LC 5 – 28 August 2012



LC 6 – 28 August 2012



GD 1 – 28 August 2012



GD 2 – 28 August 2012



GD 3 – 28 August 2012



GD 4 – 28 August 2012



GD 5 – 28 August 2012



FL 1 – 28 August 2012



FL 2 – 28 August 2012



FL 3 – 28 August 2012



FL 4 – 28 August 2012

# Appendix G

Habitat Enhancement Project Monitoring

	ECC Habitat Enhancement Project Monitoring
Habitat Enhancement Projects funded by the completed for each site and a photo is taken. This a	ECC are monitored yearly. A standardized form is appendix includes a compilation 2012 monitoring efforts.



**Alleman Dam Removal** 

ECC Project Monitoring Form		
<b>Project:</b> Alleman Dam Removal	<b>Date:</b> 8-17-2012	Observer(s): Bryan Westerberg
<b>Project Description and Photo Point:</b> Remove an irrigation diversion dam on the Alleman property on Georgetown Creek, exclude cattle and reclaim.		
Initial Monitor Date:		Project Finish Date: 2010
<b>Location and Baseline Data:</b> Georgetown, Idaho, in the field just north of where West 4 <sup>th</sup> Street turns into Narrows Road—you can see the red steel hay storage shed that was build next to the project.		
Fence line(s) Condition:		
<b>Structure(s) Condition:</b> Overall good. However, the drum and screen does not turn correctly, especially at lower water flows. Bearings may be bad, noise coming from left side when it turns.		
Visual Water Inspection (quality and flow): Good		
Road and /or Trail Condition:		
Signage:		
Agricultural Uses:		
Problems or trespass, and any necessary corrective actions:		
Wildlife Observations:		
Fish visible throughout the project		



**Bunderson Fish Bypass** 

## **ECC Project Monitoring Form Project:** Max Bunderson Irrigation **Date:** 9-27-2012 **Observer(s):** Bryan Westerberg Structure Fish Bypass **Project Description and Photo Point: Project Start Date: 2010** Replace wooden irrigation diversion on Paris Creek with rock drop structures to allow fish passage/install fish screen **Initial Monitor Date: Project Finish Date: 2010 Location and Baseline Data:** N 42 13' 45.5" W 111 22' 13.5" Fence line(s) Condition: Structure(s) Condition: Good condition, working Visual Water Inspection (quality and flow): Good **Road and /or Trail Condition:** Signage: **Agricultural Uses:** Problems or trespass, and any necessary corrective actions: N/A Wildlife Observations:



**Roy Bunderson Irrigation Structure** 

# **ECC Project Monitoring Form Project:** Roy Bunderson **Date:** 9-27-2012 **Observer(s):** Bryan Westerberg **Irrigation Structure Project Description and Photo Point: Project Start Date: 2010** Install fish ladder on irrigation structure on Paris Creek **Initial Monitor Date: Project Finish Date: 2010 Location and Baseline Data:** N 42 13' 30.1" W 111 22' 28.1" Fence line(s) Condition: Structure(s) Condition: Good **Success of Reclamation Efforts:** Visual Water Inspection (quality and flow): Flow good/quality good **Road and /or Trail Condition:** Signage: **Agricultural Uses:** Problems or trespass, and any necessary corrective actions: Wildlife Observations: Lots of fish in Cottonwood Creek



Whiskey Creek Habitat Restoration

## **ECC Project Monitoring Form Project:** Whiskey Creek Habitat **Date:** 9-17-2012 Observer(s): Bryan Westerberg Restoration **Project Description and Photo Point: Project Start Date: 2010** Improve habitat for BCT in Whiskey Creek by narrowing channel and planting riparian vegetation **Initial Monitor Date: Project Finish Date: 2010 Location and Baseline Data:** East of Highway 34 where highway crosses Whiskey Creek Fence line(s) Condition: **Structure(s) Condition:** Success of Reclamation Efforts: Looks great, area beginning to reestablish Visual Water Inspection (quality and flow): Good flow and quality Road and /or Trail Condition: Signage: **Agricultural Uses:** Problems or trespass, and any necessary corrective actions: Wildlife Observations: Several ducks, pheasant



**Oneida Narrows Riparian Protection** 

#### **ECC Project Monitoring Form Project:** Oneida Narrows **Date:** 9-17-2012 **Observer(s):** Bryan Westerberg Riparian Protection **Project Description and Photo Point: Project Start Date: 2010** Exclude cattle from the Oneida Narrows boater takeout on Bear River by installing fence and providing water source **Initial Monitor Date: Project Finish Date: 2010 Location and Baseline Data:** N 42.2125 W 111. 7807 Across from Oneida Narrows boater take out Fence line(s) Condition: Fence is in good condition, buck rail fence **Structure(s) Condition:** Alternative water source is in good working condition **Success of Reclamation Efforts:** Visual Water Inspection (quality and flow): Road and /or Trail Condition: Signage: **Agricultural Uses:** Problems or trespass, and any necessary corrective actions: Wildlife Observations:



**Alexander North Planting Location** 



**Alexander North** 

<b>ECC Project Monitor</b>	ing Form		
Project: Alexander Shrub	Date: 9-17-2012	Observer(s): Bryan Westerberg	
Plantings			
Project Description and Photo	Point:	Project Start Date: 2009	
Native shrub planting in Alexa	nder Reservoir shore	line buffer	
Initial Monitor Date:		Project Finish Date: 2010	
Location and Baseline Data:			
Two locations N 42 39' 08.7" N	<i>N</i> 111 40' 19.7" N	42 38′ 57.3″ W  111 39′ 30.7″	
Around the peninsula and east	side reservoir		
Fence line(s) Condition:			
Structure(s) Condition:			
Structure(s) Condition:			
Success of Reclamation Effort	s: There are some sh	rubs at both planting locations. Survival rates are low	
but surviving shrubs look good and vigorous .			
	J		
Visual Water Inspection (qual	ity and flow):		
Road and /or Trail Condition:			
Simon and			
Signage:			
Agricultural Uses:			
Tigit to an early and a second			
Problems or trespass, and any	necessary correctiv	e actions:	
	•		
	_		
Wildlife Observations: Geese			



**Alexander South Planting Location** 



**Alexander South** 



Midnight Mountain

ECC Project Monito	oring Form	
<b>Project:</b> Midnight Mtn. Fencing	Date: 10-23-2012	Observer(s): Bryan Westerberg
Project Description and Pho Build fencing around sensitive		Project Start Date: 2010
Initial Monitor Date:		Project Finish Date: 2010
Location and Baseline Data: N 42 16' 37" W111 32' 36"		
	Several new poles as we	ison, but spoke to Forest Service. The fence was in ell as large lag bolts were added to the fence. Fence I from the area.
Structure(s) Condition:		
Success of Reclamation Effo	rts:	
Visual Water Inspection (qu	ality and flow):	
Road and /or Trail Condition	n:	
Signage:		
Agricultural Uses:		
Problems or trespass, and a	ny necessary corrective	actions:
Wildlife Observations:		



**Kackley Springs Fish Trap** 

## **ECC Project Monitoring Form Project:** Kackley Springs Fish **Date:** 9-17-2012 **Observer(s):** Bryan Westerberg **Project Description and Photo Point: Project Start Date: 2010** Design and build a structure to exclude nonnative fish from Kackley Springs **Initial Monitor Date: Project Finish Date: 2010 Location and Baseline Data:** N 42 .5225 W 111. 796 Located where Kackley Springs merges with the Bear River below Grace operation area Fence line(s) Condition: Structure(s) Condition: Good condition Success of Reclamation Efforts: Good, seeded areas have reestablished Visual Water Inspection (quality and flow): Flow good, quality good Road and /or Trail Condition: Signage: **Agricultural Uses:** Problems or trespass, and any necessary corrective actions: Wildlife Observations: Fish visible around trap, signs of beaver



**Kackley Springs Reroute** 

<b>ECC Project Monitoring Fo</b>	orm		
<b>Project:</b> Kackley Springs Reroute	<b>Date:</b> 9-17-2012	Observer(s): Bryan Westerberg	
Trojecti Nacine, Springs Neroute	24(6, 3 1, 1011	Cooling (e). Bryan Westernerg	
<b>Project Description and Photo Point:</b>	Pro	ject Start Date: 2009	
Redirect current spring flow to a long control structures	er route through Kack	ley property. Remove dikes and other water	
control structures			
Initial Monitor Date:		ject Finish Date: 2010	
Location and Baseline Data: Just sout	th of Grace operations	s and power plant.	
Farmer lime (a) Constitutions			
Fence line(s) Condition:			
Structure(s) Condition:			
Success of Boolematics Official Lead		blicking matice regetation good willow	
<b>Success of Reclamation Efforts</b> : Looks great, grasses reestablishing, native vegetation good, willow growth—new work around pound area—looks good			
	-		
Visual Water Inspection (quality and	flow): Flow is good, q	uality good	
Road and /or Trail Condition:			
Signage:			
Signage.			
As to the settings			
Agricultural Uses:			
Problems or trespass, and any neces	sary corrective actions	s:	
Wildlife Observations:			



# **ECC Project Monitoring Form Project:** Aquatic Nuisance signs **Date:** 10-17-12 Observer(s): Bryan Westerberg **Project Description and Photo Point: Project Start Date: 2009** Install interpretive signage at high-use boating and fishing areas warning of aquatic nuisance species **Initial Monitor Date: Project Finish Date: 2009 Location and Baseline Data:** PacifiCorp boating ramps and recreation sites along the Bear River **Fence line(s) Condition:** Structure(s) Condition: Signs good, some are somewhat weathered, but still readable **Success of Reclamation Efforts:** Visual Water Inspection (quality and flow): **Road and /or Trail Condition:** Signage: Signs good, present **Agricultural Uses:** Problems or trespass, and any necessary corrective actions: Wildlife Observations:



**Keetch Fish Screen** 

#### **ECC Project Monitoring Form Project:** Keetch Fish Screen **Date:** 9-27-2012 **Observer(s):** Bryan Westerberg **Project Description and Photo Point: Project Start Date: 2005** Convert 198 acres of cropland from flood irrigation to sprinkler. Install pumping plant and water control system and screen. **Initial Monitor Date: Project Finish Date: 2008 Location and Baseline Data:** W-111.2884 N42.2517 Fence line(s) Condition: **Structure(s) Condition:** Pumping plant and screen in good condition **Success of Reclamation Efforts:** Visual Water Inspection (quality and flow): Road and /or Trail Condition: Signage: **Agricultural Uses:** Problems or trespass, and any necessary corrective actions: Wildlife Observations:



**Bailey Creek Fencing** 

ECC Project Monitorin	g Form	
Project: Bailey Creek Fencing	Date: 9-21-2012	Observer(s): Bryan Westerberg
Project Description and Photo P	oint: [	Project Start Date: 2010
Build 500 ft of riparian fence at t		•
	_	
Initial Monitor Date: Location and Baseline Data:	P	Project Finish Date: 2010
Location and baseline Data.		
W-111.6003 N42.5595		
	egon Road in the Bailey	Creek subdivision, Caribou County, ID Fencing is
about 3 miles up an ATV trail.		
Fence line(s) Condition: Good co	ondition, no cattle prese	ent
Structure(s) Condition:		
Structure(s) condition.		
Success of Reclamation Efforts:		
Visual Water Inspection (quality	and flow):	
Road and /or Trail Condition:		
Road and for Trail Condition.		
Signage:		
Agricultural Uses:		
Problems or trespass, and any n	ecessary corrective acti	ons:
Wildlife Observations:		
Mule deer, grouse		



**Battle and Mink Creek** 

ECC Project Monitoring Form		
<b>Project:</b> Battle and Mink Creek	<b>Date:</b> 9-27-2012	Observer(s): Bryan Westerberg
<b>Project Description and Photo Poin</b> Relocate six corrals from the Battle		ject Start Date: 2010 neds
Initial Monitor Date:	Pro	ject Finish Date: 2010
<b>Location and Baseline Data:</b> N 42 12' 18.3" W111 45' 35.6"		
Fence line(s) Condition:		
Structure(s) Condition: Good condi	ition	
Success of Reclamation Efforts:		
Visual Water Inspection (quality an	d flow):	
Road and /or Trail Condition:		
Signage:		
Agricultural Uses:		
Problems or trespass, and any nece	essary corrective action	s:
Wildlife Observations:		



**Bailey Creek Culvert** 

<b>ECC Project Monitorin</b>	g Form	
Project: Bailey Creek Culvert	<b>Date:</b> 9-17-2012	Observer(s): Bryan Westerberg
Project Description and Photo P		Project Start Date: 2007
Replace culvert to remove aquat	ic barrier	
Initial Monitor Date:	Project Finish	Date: 2008/ Lower culvert not complete
Location and Baseline Data:		
Bailey Creek Road, Caribou Coun	ty, ID	
Fence line(s) Condition:		
Structure(s) Condition (diversion condition	ns, fish screens, build	ings): Structure in good condition, bridge good
Success of Reclamation Efforts:		
Visual Water Inspection (quality	and flow): Flow is go	ood
Road and /or Trail Condition:		
Signage:		
Agricultural Uses:		
Problems or trespass, and any n	ecessary corrective a	ctions:
Wildlife Observations:		



**Laurie Harris Spring** 

ECC Project Monitoring Form			
<b>Project:</b> Laurie Harris Spring	<b>Date:</b> 9-12-2012	Observer(s): Bryan Westerberg	
Project Description and Photo Po		Project Start Date: 2007	
Winter feedlot relocation-alternat	e water source-stred	am reclamation-grazing removal	
Initial Monitor Date:		Project Finish Date: 2008	
Location and Baseline Data:			
Laurie Harris, 667 Gentile Road, G	race, Idaho		
Fence line(s) Condition: Good wo	orking condition		
Structure(s) Condition (diversions	s, fish screens, build	ings): Work performed on spring boxes	
<b>Vegetation and Success of Reclamation Efforts:</b> Vegetation looks good. Willows planted fall 2009. Willows growing			
Visual Water Inspection (quality and flow): Water quality improving			
Road and /or Trail Condition:			
Signage:			
Agricultural Uses:			
Problems or trespass, and any ne	cessary corrective a	ctions:	
Wildlife Observations:			



**Trout Creek** 

ECC Project Monitoring Form			
<b>Project:</b> Trout Creek Restoration	<b>Date:</b> 9-17-2012	Observer(s): Bryan Westerberg	
<b>Project Description and Photo Point:</b> <i>Reclamation of Trout Creek</i>	Pr	oject Start Date: 2007	
-			
Initial Monitor Date:	Pro	oject Finish Date: 2008	
Location and Baseline Data:			
-111.7019 42.4596			
Lago Road, Caribou County, ID			
Fence line(s) Condition:			
Structure(s) Condition (diversions, fis	h screens, buildings	<b>)</b> :	
Vegetation and Success of Reclamatic	on Efforts: Vegetation	on in good condition	
Visual Water Inspection (quality and	flow): Quality good		
Road and /or Trail Condition:			
Signage:			
A. C. D. S. Hiller			
Agricultural Uses:			
Problems or trespass, and any necess	ary corrective action	ns:	
Wildlife Observations:			
Lots of fish in Trout Creek			



**Whiskey Creek** 

ECC Project Monitoring Form			
Project: Whiskey Creek	<b>Date:</b> 9-17-2012	Observer(s): Bryan Westerberg	
Project Description and Pho Stream reclamation /reroute		Project Start Date: 2008	
Initial Monitor Date:  Location and Baseline Data:	:	Project Finish Date: 2009	
Fence line(s) Condition:			
Structure(s) Condition (dive	rsions, fish screens, bui	ildings): Good condition	
Success of Reclamation Efforts: Good condition			
Visual Water Inspection (quality and flow): Good			
Road and /or Trail Condition: Good			
Signage:			
Agricultural Uses:			
Problems or trespass, and any necessary corrective actions:			
Wildlife Observations:			



**Bunderson Barn** 



**Bunderson Fence** 

ECC Project Monitoring Form		
<b>Project:</b> Bunderson Fencing	<b>Date:</b> 9-27-2012	Observer(s): Bryan Westerberg
Project Description and Photo I Move calving barn/fence stream		Project Start Date: 2007
Initial Monitor Date:  Location and Baseline Data:		Project Finish Date: 2008
N42 .2304 W111 .3673		
Fence line(s) Condition:		
Structure(s) Condition (diversion	ns, fish screens, build	dings): Barn and fence in good condition
Vegetation and Success of Recl	amation Efforts: Veg	etation is good
Visual Water Inspection (qualit	y and flow): Quality g	good
Road and /or Trail Condition:		
Signage:		
Agricultural Uses:		
Problems or trespass, and any	necessary corrective	actions:
Wildlife Observations:		



Eightmile Canyon #1

ECC Project Monitoring Form			
Project: Eightmile Canyon #1	<b>Date:</b> 9-17-2012	Observer(s): Bryan Westerberg	
<b>Project Description and Photo Poi</b> <i>Realign trail 332 out of riparian are</i>		Project Start Date: 2007	
Initial Monitor Date:		Project Finish Date: 2008	
Location and Baseline Data: Caribou National Forest/ Eightmile	e Canyon	•	
Fence line(s) Condition:			
Structure(s) Condition (diversions	, fish screens, build	ngs):	
Success of Reclamation Efforts: O	ld trail not marked, '	'no travel" sign not present, travel still continuing	
Visual Water Inspection (quality a	nd flow):		
Road and /or Trail Condition: New trail looks goodold trail still being traveled, needs signage			
Signage:			
Agricultural Uses:			
Problems or trespass, and any necessary corrective actions:			
Wildlife Observations:			



Eightmile Canyon #2

ECC Project Monitoring Form			
<b>Project:</b> Eightmile Canyon #2	<b>Date:</b> 9-17-2012	Observer(s): Bryan Westerberg	
Project Description and Photo Po Close/obliterate road out of ripari		Project Start Date: 2007	
Initial Monitor Date:		Project Finish Date: 2008	
Location and Baseline Data: Caribou National Forest/ Eightmile	e Canyon		
Fence line(s) Condition:			
Structure(s) Condition (diversions, fish screens, buildings): Road still closed/no use			
Success of Reclamation Efforts: Good. Protected area recovering.  Visual Water Inspection (quality and flow):			
Road and /or Trail Condition:			
Signage:			
Agricultural Uses:			
Problems or trespass, and any necessary corrective actions:			
Wildlife Observations:			



Eightmile Canyon #3

## **ECC Project Monitoring Form Project:** Eightmile Canyon #3 **Date:** 9-17-2012 **Observer(s):** Bryan Westerberg **Project Description and Photo Point: Project Start Date: 2007** Boulder placement to stop camping/ATV use in riparian area **Initial Monitor Date: Project Finish Date: 2008 Location and Baseline Data:** Caribou National Forest/Eightmile Canyon/several locations Fence line(s) Condition: Structure(s) Condition (diversions, fish screens, buildings): Boulders still in place Success of Reclamation Efforts: Good condition/protected area recovering Visual Water Inspection (quality and flow): **Road and /or Trail Condition:** Signage: **Agricultural Uses:** Problems or trespass, and any necessary corrective actions: Wildlife Observations:




Eightmile Canyon #4

ECC Project Monitoring	g Form	
<b>Project:</b> Eightmile Canyon #4	<b>Date:</b> 9-17-2012	Observer(s): Bryan Westerberg
Project Description and Photo Po Close/obliterate road	oint:	Project Start Date: 2007
Initial Monitor Date:		Project Finish Date: 2008
Location and Baseline Data: Caribou National Forest/Eightmile	e Canyon	
Fence line(s) Condition:		
Structure(s) Condition (diversion	s, fish screens, build	ings):
Vegetation and Success of Reclar	mation Efforts: Old	road is reclaiming well/good condition
Visual Water Inspection (quality	and flow):	
Road and /or Trail Condition:		
Signage:		
Agricultural Uses:		
Problems or trespass, and any ne	ecessary corrective a	ctions:
Wildlife Observations:		



Eightmile Canyon #5, Bridge #1



Eightmile Canyon #5, Bridge #2

ECC Project Monitoring	Form	
<b>Project:</b> Eightmile Canyon #5	<b>Date:</b> 9-17-2012	Observer(s): Bryan Westerberg
Project Description and Photo Po	int:	Project Start Date: 2007
Initial Monitor Date:		Project Finish Date: 2008
Location and Baseline Data: Caribou National Forest/Eightmile	Canyon Road	
Fence line(s) Condition:		
Structure(s) Condition (diversions	s, fish screens, build	ings): Bridges in good working order
Success of Reclamation Efforts:		
Visual Water Inspection (quality a	and flow):	
Road and /or Trail Condition:		
Signage:		
Agricultural Uses:		
Problems or trespass, and any ne	cessary corrective a	ctions:
Wildlife Observations:		



Eightmile Canyon #6

ECC Project Monitoring	g Form	
<b>Project:</b> Eightmile Canyon #6	<b>Date:</b> 9-17-2012	Observer(s): Bryan Westerberg
Project Description and Photo Po Close 0.6-mile user-defined route	int:	Project Start Date: 2007
Initial Monitor Date:		Project Finish Date: 2008
Location and Baseline Data:		
Caribou National Forest/Eightmile	e Canyon Road	
Fence line(s) Condition:		
Structure(s) Condition (diversions	s, fish screens, build	ings):
Success of Reclamation Efforts: (	Closed, looks good	
Visual Water Inspection (quality	and flow):	
Road and /or Trail Condition:		
Signage:		
Agricultural Uses:		
Problems or trespass, and any ne	cessary corrective a	ctions:
Wildlife Observations:		



Eightmile Canyon #7

ECC Project Monitoring	g Form	
<b>Project:</b> Eightmile Canyon #7	<b>Date:</b> 9-17-2012	Observer(s): Bryan Westerberg
Project Description and Photo Po Close 0.3-mile user-defined route	int:	Project Start Date: 2007
Initial Monitor Date:		Project Finish Date: 2008
Location and Baseline Data: Caribou National Forest/Eightmile	· Canyon Road	
Fence line(s) Condition:		
Structure(s) Condition (diversions	s, fish screens, buildi	ings):
Success of Reclamation Efforts: C	losed, good conditio	n
Visual Water Inspection (quality a	and flow):	
Road and /or Trail Condition:		
Signage:		
Agricultural Uses:		
Problems or trespass, and any ne	cessary corrective a	ctions:
Wildlife Observations:		



Eightmile Canyon #8

ECC Project Monitoring Form			
Project: Eightmile Canyon #8	<b>Date:</b> 9-17-2012	Observer(s): Bryan Westerberg	
Project Description and Photo Po Eightmile Canyon/Caribou National		Project Start Date: 2007	
Initial Monitor Date:	ar i orest	Project Finish Date: 2008	
Location and Baseline Data:		Project Fillish Date: 2008	
Fence line(s) Condition:			
Structure(s) Condition (diversions	s, fish screens, build	ings): Road still closed	
Success of Reclamation Efforts: 0	Good condition		
Visual Water Inspection (quality and flow):			
Road and /or Trail Condition:			
Signage:			
Agricultural Uses:			
Problems or trespass, and any ne	cessary corrective a	ctions:	
Wildlife Observations:			



Eightmile Canyon #9

ECC Project Monitoring	g Form	
<b>Project:</b> Eightmile Canyon #9	<b>Date:</b> 9-17-2012	Observer(s): Bryan Westerberg
Project Description and Photo Po Close/obliterate trail	oint:	Project Start Date: 2007
Initial Monitor Date:		Project Finish Date: 2008
Location and Baseline Data:		
Fence line(s) Condition:		
Structure(s) Condition (diversion	s, fish screens, build	ings):
Success of Reclamation Efforts:	Good overall condition	n
Visual Water Inspection (quality	and flow):	
Road and /or Trail Condition:		
Signage:		
Agricultural Uses:		
Problems or trespass, and any ne	ecessary corrective a	ctions:
Wildlife Observations:		



**Eightmile Canyon #10** 

ECC Project Monitoring Form			
Project: Eightmile Canyon #10	<b>Date:</b> 9-17-2012	Observer(s): Bryan Westerberg	
Project Description and Photo Poil	nt:	Project Start Date: 2007	
•		restrict ATV access to riparian area	
Initial Monitor Date:		Project Finish Date: 2008	
Location and Baseline Data:		•	
Fence line(s) Condition:			
Structure(s) Condition (diversions, good, some camping taking place of		ngs): Boulders still present, vegetation looks	
Success of Reclamation Efforts: Go	ood		
Visual Water Inspection (quality and flow):			
Road and /or Trail Condition:			
Signage:			
Agricultural Uses:			
Problems or trespass, and any necessary corrective actions:			



**Nounan Road Crossing** 

ECC Project Monitoring Form			
<b>Project:</b> Nounan Road Crossing of Skinner Creek	<b>Date:</b> 9-17-2012	Observer(s): Bryan Westerberg	
Project Description and Photo Point Culvert replacement and stream recla		Project Start Date: 2006	
Initial Monitor Date:		Project Finish Date: 2008	
<b>Location and Baseline Data:</b> Skinner Road, Montpelier, Idaho			
Fence line(s) Condition:			
Structure(s) Condition (diversions, f the silt from under the bridge—large Success of Reclamation Efforts:		ngs): Good condition. Someone has cleaned out es of bridge, 6-8 ft deep.	
Visual Water Inspection (quality and flow): Quality good			
Road and /or Trail Condition:			
Signage:			
Agricultural Uses:			
Problems or trespass, and any neces	ssary corrective ac	tions:	
Wildlife Observations:			



**Cottonwood Creek Lower Diversion** 

ECC Projects Monitoring Form Cottonwood CR
Project: Observer(s):
Project: Date: Observer(s): Ferrell  Date: Date: Observer(s): Ferrell
Project Description and Photo Point: , Project Start Date:
Irrigation screen to prevent
fish entrainment.
Initial Monitor Date: Project Finish Date:
NAD83) 12T 0436234 Water wheel driven single drum.
(NAD83) 12T 0436234
4686935
Fenceline(s) Condition:
N/A
Structure(s) Condition: (diversions, fish screens, buildings)
When water flows are low the water wheel wont turn,
Vegetation and/or Revegetation: (condition and species)
N/A
Success of Reclamation Efforts:
N/A
Visual Water Inspection: (quality and flow)
N/A
Road and/or Trail Conditions:
/V/A
Signage:
$\Delta I/A$
/ / / / 1
Agricultural Uses:
Problems or trespass, and any necessary corrective actions:
Clogs regularly with algae. Also went run durring times of
low wester levels.
Wildlife Observations:
Bonneville Cutthroat Trout



EOOD ' LM 'L' E
ECC Projects Monitoring Form Cub River
Project: Sharp Fish Screen Date: Observer(s): Ferrell
Project Description and Photo Point: Project Start Date:  Irrigation screen to limit Fish entrainment.
Initial Monitor Date: Project Finish Date:
Location and Baseline Data: (NAD83) 12T 439748 4661532 Four electric powered drums.
Fenceline(s) Condition:
Structure(s) Condition: (diversions, fish screens, buildings) The lower most drum broke in half from to much water pressure and had to be removed and rebuilt.
Vegetation and/or Revegetation: (condition and species)
Success of Reclamation Efforts:
Visual Water Inspection: (quality and flow)  N/A
Road and/or Trail Conditions:
Signage:
Agricultural Uses:
Problems or trespass, and any necessary corrective actions: The inability to control the amount of water flow through each screen was putting to much pressure on the lowest screen causing it to break, They are in process of fixing this.  Wildlife Observations:
Bonneville Cutthroat Trout
Bot,

ECC Projects Monitoring Form (ub River
Project:   Date: 10-24-12 Observer(s): Ferrell
Project Description and Photo Point: Project Start Date:  Imagation screen to limit fish entrainment.
Initial Monitor Date: Project Finish Date:
Location and Baseline Data: (1/1) 83 17 + 36740 4657563
Two electric powered drums.
Fenceline(s) Condition:
Structure(s) Condition: (diversions, fish screens, buildings) Multiple drive chain breaks.
Vegetation and/or Revegetation: (condition and species)
Success of Reclamation Efforts:
Visual Water Inspection: (quality and flow)
Road and/or Trail Conditions:
Signage:
Agricultural Uses:
Problems or trespass, and any necessary corrective actions: Beavers keep getting caught in the screens and breaking them.
Wildlife Observations: Bonneville Cutthreat Trout
Rainbow Trout Brown Trout

ECC Projects Monitoring Form Cub River
Project: Albert Moser Screen 10-24-12 Observer(s): Ferrell
Project Description and Photo Point: Project Start Date:
Icrigation screen to limit
Initial Monitor Date: Project Finish Date:
Location and Baseline Data: (NAD93) 12T 0447 563 4665374
Two water wheels and four drum screens.
Fenceline(s) Condition:
Structure(s) Condition: (diversions, fish screens, buildings) Drum rubber seals had to be reflaced. Also had multiple water wheel failures which led to both water wheels being partially rebuilt.
Vegetation and/or Revegetation: (condition and species)
Success of Reclamation Efforts:
N/A
Visual Water Inspection: (quality and flow)
N/A
Road and/or Trail Conditions:
N/A
Signage:
N/A
Agricultural Uses:
Problems or trespass, and any necessary corrective actions: Modify headgate structure to limit gravel transport into screen structure during high flow years. (See Back for additional into.)
Dack for additional into.)
Wildlife Observations: Bonneville Cutthroat Trout Sculpin

ECC Projects Monitoring	Form / / d
**************************************	Georgetown CR.
Alleman Lower	Date: 10-24-12 Observer(s): Ferrel/
Project Description and Photo Point:	Project Start Date:
Fish entrainment	
Initial Monitor Date:	Project Finish Date:
Location and Baseline Data: (NAD8	Project Finish Date: 3)12T 466876 4702717
Internal water whoel ran	drum screen.
NIA	
Structure(s) Condition: (diversions, fish screen	ens, buildings)
Good	
Vegetation and/or Revegetation: (condition a	and species)
Success of Reclamation Efforts:	
Visual Water Inspection: (quality and flow)	
N/A	
Road and/or Trail Conditions:	
N/A	
Signage:	
N/A	
Agricultural Uses: N/A	
Problems or tresposs, and any necessary co The design of screen has to be and water flow to been it no	errective actions: constantly adjusted to water levels unning right.
Bonneville Cuthroat Trous	
Bonneville Cultimaai Trau	
Brook Trout	

ECC Projects Monitoring Form Skinner Ck.
Project: Skinner Louer Date: Observer(s): Ferrel/
Project Description and Photo Point: Project Start Date:
Irrigation screen to limit
fish entrainment.
Initial Monitor Date: Project Finish Date:
Location and Baseline Data: (NAD 83) 12T 462949 4703112
Cowanda Screen
Fenceline(s) Condition:
N/A
Structure(s) Condition: (diversions, fish screens, buildings)
Screening is bent and bolts missing, attempts to fix have been
11051111065111
Vegetation and/or Revegetation: (condition and species)
MA
Success of Reclamation Efforts:
N/A
Visual Water Inspection: (quality and flow)
NIA
Road and/or Trail Conditions:
N/A
Signage:
N/A
Agricultural Uses:
Problems or trespass, and any necessary corrective actions:
Design flaws - when all water is being taken through the screen the fish go down past the screen as designed into a dewatered strawn.  Redesign screen is the necessary corrective action.  Wildlife Observations:  Bonneville Cutthroat Trout
the fish go down past the screen as designed into a devatered strain
Medisign screen is the necessary corrective action.
Wildlife Observations:
Donneville Cutthroat I rout

ECC Projects Monitoring Form					
ECC Projects Monitoring Form Skinner Ck.					
Project: Skinner Lower Date: 10-24-12 Observer(s): Ferrell					
Project Description and Photo Point: Project Start Date:					
Irrigation screen to limit					
tish entrainment.					
Initial Monitor Date: Project Finish Date:  Location and Baseline Data: (1/1) 92 12 7 460 03 7 4700 714					
Location and Baseline Data: (NAD 83) 127 462037 4702714					
Single Cowanda Screen					
Fenceline(s) Condition:					
Structure(s) Condition: (diversions, fish screens, buildings)					
Good					
Vegetation and/or Revegetation: (condition and species)					
Success of Reclamation Efforts:					
NIA					
Visual Water Inspection: (quality and flow)					
MA					
Road and/or Trail Conditions:					
NIA					
Signage:					
N/A					
Agricultural Uses:					
Problems or trespass, and any necessary corrective actions:					
land owner constantly opens bypass headoute which renders					
land owner constantly opens bypass headgate which renders screen inoperable. Land owner claims this is needed to prevent bank					
Wildlife Observations:					

## Appendix H

2013 Implementation Schedule

Table H-1. Bear River Hydroelectric Project - 2013 Implementation Schedule Next Deliverable **End Date License Article** Action Deliverable Start Date Date Comments Includes results of studies/monitoring, description of anticipated activities, report of funding accounts, and compliance with Art. 401 Report in consultation with ECC 1-Jan-05 22-Dec-33 1-March-13 2012 Annual Report operational requirements. Draft report to ECC for 30-day review prior to FERC submittal. Provide admin support, point of contact for ECC, some grant writing, attempt to identify Art. 402 willing landowners, apply for permits as ECC participation/oversight 1 FTE and normal administration 1-Jan-05 22-Dec-33 Ongoing necessary for actions; annual report and grant fund administration. Bonneville Cutthroat Trout Restoration Plan in Consultation Art. 403 1-Jan-07 1-Nov-08 This project was completed in 2008. 23-Dec-08 (BCT) Restoration Plan with ECC Bonneville Cutthroat Trout Art. 403 Genetic Sampling Study genetic data collection and 1-Sep-04 22-Dec-11 1-Sep-07 This project was completed in 2007. analysis Art. 403 27-Jan-07 Aerial Photography Thermal images of Bear River 1-Jun-05 22-Dec-11 This project was completed in 2007. Bonneville Cutthroat Trout Art. 403 1-May-05 11-Feb-09 Telemetry Study 22-Dec-11 This project was completed in 2009. Telemetry Report Develop a Bonneville cutthroat Art. 403 22-Dec-08 trout broodstock at the Grace 22-Dec-10 22-Dec-10 This project was completed in 2010. Broodstock Development Hatchery in Grace Idaho. \$100K/yr, for remaining term of license; Conservation Hatchery Fund Bonneville cutthroat trout funds may also be used for habitat Art. 404 22-Dec-10 22-Dec-33 22-Dec-13 Program hatchery operations restoration, land & water, or fish passage; may carry over to subsequent years.

22-Dec-04

22-Dec-33

22-Dec-13

Funding for habitat and water

quality enhancements

**Habitat Restoration** 

Program

Art. 405

\$167K/yr; funds may also be used for land

and water acquisition or fish passage; may

carry over to subsequent years. Annual grant cycle begins with release of funding flyer in

Table H-1. Bear River Hydroelectric Project - 2013 Implementation Schedule Next Deliverable **License Article End Date** Action Deliverable Start Date Date Comments January. Projects are typically ranked at March subcommittee meeting and approved at April ECC meeting. \$300K/yr; funds may also be used for habitat restoration or fish passage; may carry over to subsequent years. Funds may only be used Funding for purchase of Land and Water for habitat restoration on lands acquired Art. 406 conservation easements and land 22-Dec-04 22-Dec-33 22-Dec-13 Acquisition Program under this fund or for fish passage if it is for and water acquisition one of the PacifiCorp facilities and fish passage is prescribed by USFWS. Ongoing 2012 grant cycle throughout year. Funding for surveys, studies, Art. 407 Monitoring in Black Canyon 1-Apr-05 1-Apr-11 This project was completed in 2011. 2-May-11 reports, six-year study term Art. 408 (Grace MSF modified by Documented annually to the Soda - 150 cfs downstream; Grace - 65 cfs; Implement minimum flows Cove 2-Dec-05 22-Dec-33 1-March-13 FERC Oneida - 251 cfs downstream. Decommissioning Order) Consult annually (prior to April 1) with ECC to Maintenance schedule Documented annually to the minimize drawdowns and coordinate Art. 408 1-Apr-04 22-Dec-33 31-March-13 FERC consultation maintenance activities; consult with ECC in emergencies if practicable. Continued suspension of Art.409 Fish Stranding Minimization Plan was confirmed by FERC on October 17, 2012, in an issuance Fish Stranding Documentation of plan Art. 409 30-Sept-04 22-Dec-33 Suspended that confirmed that PacifiCorp had complied Minimization Plan compliance in Annual Report. with Ordering paragraph (b) of FERC's June 3, 2011, Order Approving Suspension of the Fish Stranding Minimization Plan. Art. 410 Implement flow redirection plan. 22-Dec-08 22-Dec-09 22-Dec-09 This project was completed in 2009. Kackley Springs

Table H-1. Bear River Hydroelectric Project - 2013 Implementation Schedule

License Article	Action	Deliverable	Start Date	End Date	Next Deliverable Date	Comments
Art. 412	Implement ramp rates	Documented annually to the FERC in the annual report.	22-Dec-04	22-Dec-33	1-Mar-2013	Soda - 1.2 ft/hr, ascending and descending measured at USGS gage 10079500; Oneida - 2.0 ft/15 min on the descending arm at USGS gage 10086500. Black Canyon Boater Flow – 1 FT/HR on the descending arm.
Art. 413	Water quality monitoring and reporting	Bear River Project 401 Clean Water Act Certification.	1-May-04	30-Sep-09	1-Mar-09	IDEQ accepted the Oneida water quality study and supplemental analysis as indicating no significant project contributions to exceedances of water quality criteria. This project was completed in 2009.
Art. 415	Operations and Compliance Plan Implementation	Documented annually to the FERC	22-Dec-04	22-Dec-33	1-March-13	On-going; provides proper functioning equipment used to meet minimum flow and ramping requirements, reporting requirements, and reasonable tolerances.
Art. 415	Operations and Compliance Plan	Document changes/updates	1- Oct-05	28-Feb-06	28-June-13	Provide updated procedures for calibrating equipment and releasing instream flows. Updated plan will be submitted to FERC in 2013 after ECC review.
Art. 416	Oneida campground funding	Reimbursement to BLM	1-May-05	22-Dec-33	1-Oct-13	Annual \$10K reimbursement to BLM upon invoice; funds do not carry over.
Art. 416	Maintain recreation sites	Maintain constructed facilities	1-May-05	22-Dec-33	Ongoing	Maintain sites as described in Recreation and Traffic Safety Plan and Site Management Plans.
Art 416	Assistance to Caribou County	Check to County	1-May-05	22-Dec-33	1-Oct-13	Annual \$3K reimbursement to county; does not carry over.
Art. 417	Maintain signs along Oneida road	Review, repair and replace signs as needed.	1-May-05	22-Dec-33	15-May-13	Annually replace or repair traffic signs along the Oneida road (\$1K).
Art. 417	Oneida Road Improvements	Complete Road Work	1-Aug-06	1-Jul-07	1-Oct-08	This project was completed in 2008.

Table H-1. Bear River Hydroelectric Project - 2013 Implementation Schedule Next Deliverable **License Article** Deliverable Start Date **End Date** Date Action Comments Annual \$3K funding to law enforcement Check to Franklin County Art. 417 Law enforcement 1-May-05 22-Dec-33 1-Oct-13 agency and use of company's radio Sherriff's Department frequency, does not carry over. Twice annually, on the Oneida Project road Art. 417 Dust abatement Dust Abatement 1-May-05 22-Dec-33 Summer-13 100 ft. on either side of Maple Grove and Redpoint Campgrounds. Art. 418 Grace Spill Gate Gates installed and functioning 1-Apr-06 22-Dec-33 This project was completed in 2008. 1-Oct-08 Report on whitewater releases based on available water; Years 2-4, "Opportunistic Releases" only; Years 5-7, "Scheduled Whitewater flows in Black Art.419 Documentation in Annual Report 1-May-05 22-Dec-33 1--Mar-13 Releases; Years 8-License term, revised Canyon program will be reported on per Boater Flow Agreement approved by ECC and FERC in 2012. Record of water releases for power, irrigation, 401 Cert. Oneida Operations Report Annual Report to IDEQ 30-Nov-05 30-Nov-33 30-Nov-13 or flood control. Submit to IDEQ With available water, target is 900 cfs below Boatable flows in Oneida Art. 420 1-May-05 22-Dec-33 powerhouse between Memorial Day and Labor Documentation in annual report Ongoing reach Day. Starting in 2012, all releases will be scheduled between April 1 and June 5. Four Black Canyon Boatable Develop annual schedule and weekend releases to be scheduled: three two-Art. 421 5-Mar-08 22-Dec-33 20-March-13 flow release schedule submit to FERC. day events and one three-day event. Schedule to be coordinated between American

Whitewater, PacifiCorp and ECC.

Table H-1. Bear River Hydroelectric Project - 2013 Implementation Schedule Next Deliverable **End Date License Article** Action Deliverable Start Date Date Comments Website will present whitewater calendar dates; flows for current and prior 6 days in Maintain website, flow phone and hourly averages, and 7-day forecast; gages Art. 422 Flow Phone and website prepare annual schedule of 1-May-05 Ongoing 22-Dec-33 linked to Flow Phone (daily) and website (4whitewater flows. hr intervals). Whitewater release calendar posting will be reported on website. FERC Order approving HPMP was received in Continue to implement 2008. Implementation of plan to be reported Art. 423 Protect historical resources Interpretation and Education Plan 2-Jan-05 22-Dec-33 22-Jan-13 annually to FERC prior to January 22 of each and annual site monitoring. year. Site Plans developed in consultation with the Land Management Plan and Site ECC; buffer zone management through Plan implementation. Monitoring modified leases. Maintenance of exclusion Art. 424 and 425 of all lands and noxious weed 2-Jan-05 22-Dec-33 Ongoing Land Management fences, treatment of noxious weeds and control. Finish removal of monitoring of user or trespass impacts. interior fences. Updated LMP submitted to FERC in 2012. Fencing of selected riparian areas in Cove Initial bypass reach, while allowing landowners to construction exercise stock watering rights. This project is Fencing in Cove Bypass Art. 426 1-Apr-05 22-Dec-33 complete Fences Reach complete. Maintenance of fences to be (Maintenance completed by PacifiCorp through life of on-going). license. Annually file with FERC a report of any easement or rights-of-way granted in the Art. 428 Interests in project lands Report to FERC 22-Dec-04 22-Dec-33 31-Jan-13 previous year no later than January 31. Sixty days before conveying any interest in project lands a letter must be submitted to FERC. Report on Cove Art. 429 Report to ECC and FERC 5/1/2006 3/31/2007

**Decommissioning Expenses** 

Complete

This requirement was completed in 2007.