APPENDIX E-8B

REPRESENTATIVE KOP PHOTOGRAPHS—OPERATIONS

© February 2004 PacifiCorp Appendix E-8B.doc

K5: J.C. BOYLE RESERVOIR FROM PIONEER PARK EAST—HIGH POOL CONDITIONS



K5: J.C. BOYLE RESERVOIR FROM PIONEER PARK EAST—LOW POOL CONDITIONS




J.C. BOYLE RESERVOIR AT MAINTENANCE DRAWDOWN CONDITIONS (VIEW 1)



J.C. BOYLE AT MAINTENANCE DRAWDOWN CONDITIONS (VIEW 2)



BB2: KLAMATH RIVER FROM BRIDGE BELOW J. C. BOYLE DAM




BB5: J.C. BOYLE BYPASS REACH VIEW #2 FROM ACCESS ROAD

Waterflow Low:

325 cfs

Looking Upstream





Medium: 700 cfs

High: 1,575 cfs

Appendix E-8B Page 4

HC6: KLAMATH RIVER (CALDERA RAPIDS) FROM FRAIN RANCH





C1: COPCO LAKE FROM MALLARD COVE RECREATION AREA—HIGH POOL CONDITIONS

C1: COPCO LAKE FROM MALLARD COVE RECREATION AREA—LOW POOL CONDITIONS





IG5: IRON GATE RESERVOIR FROM MIRROR COVE RECREATION AREA—HIGH POOL CONDITIONS

IG5: IRON GATE RESERVOIR FROM MIRROR COVE RECREATION AREA—LOW POOL CONDITIONS








IG7: IRON GATE RESERVOIR FROM LONG GULCH RECREATION AREA—LOW POOL CONDITIONS



IG12: KLAMATH RIVER FROM IRON GATE HATCHERY RIVER ACCESS



BG3: KLAMATH RIVER FROM TREE OF HEAVEN RIVER ACCESS BOAT RAMP

